THE BOARD OF DIRECTORS HAYWARD GEOLOGIC HAZARD ABATEMENT DISTRICT (GHAD)

RESOLUTION NO. 16-06

RESOLUTION CONFIRMING ASSESSMENT FOR THE HAYWARD GHAD AND ORDERING LEVY AND COLLECTION THEREOF

WHEREAS, on March 1, 2016, the Hayward City Council adopted Resolution No. 16-030, approving and ordering the formation of the Hayward GHAD and appointed itself as the Board of Directors of the Hayward GHAD (GHAD Board);

WHEREAS, on October 25, 2016, pursuant to Resolution No. 16-03, the GHAD Board approved the Plan of Control for the La Vista development and pursuant to Resolution No. 16-04, ordered the levy and collection of an assessment based on the Plan of Control and Engineer's Report attached hereto and incorporated herein as <u>Attachment A</u> in order to pay for the cost and expenses of maintaining and operating GHAD improvements acquired or constructed pursuant to Public Resources Code sections 26500 *et seq.*;

WHEREAS, Resolution No. 16-04 declares the GHAD Board's intention to assess the property within the La Vista development for fiscal year 2016/2017 and for subsequent years, all or a part of the amounts set forth in the Engineer's Report, and prepared pursuant to the provisions of Public Resources Code section 26651 and Article XIII(D), Section 4 of the California Constitution; the annual assessment amount is recommended at \$1,502/residential unit which will be adjusted annually based on the San Francisco-Oakland-San Jose Consumer Price Index (CPI);

WHEREAS, on October 31, 2016, notice of the December 13, 2016 public hearing was delivered to the landowner within the La Vista development; and

WHEREAS, Resolution No. 16-04 directs the GHAD Clerk to deliver all the assessment ballots received from the record owner to the GHAD Board prior to the start of the public hearing on December 13; at this same hearing the GHAD Board will consider all protests against the proposed assessment and tabulate the assessment ballots; in tabulating the ballots, the ballots shall be weighted according to the proportional financial obligation on the affected property; if there is no majority protest, the GHAD Board shall authorize the assessment.

NOW, THEREFORE, the GHAD Board hereby resolves and orders that:

- 1. The GHAD Clerk caused notice to be provided of the December 13, 2016 public hearing in accordance with Public Resources Code sections 26651 through 26653 and Article XIII(D) Section 4 of the California Constitution.
- 2. The public hearing was held before the GHAD Board on December 13, 2016 at 7:00 p.m. at Hayward City Hall, 777 B St., Hayward, California. At the hearing, the GHAD Board heard and considered any and all protests to the proposed assessment. At the hearing, the

GHAD Clerk delivered to the GHAD Board the ballot received from the record owner of the La Vista property within the Hayward GHAD. The GHAD Board tabulated the ballot and weighted it according to the proportional financial obligation on the affected property. The GHAD Board then closed the hearing.

- 3. Based upon the tabulation of the ballot, the GHAD Board finds that there is no majority protest. Therefore, the GHAD Board is authorized to levy the proposed assessment pursuant to Public Resources Code section 26653 and Article XIII(D), Section 4 of the California Constitution.
- 4. The GHAD Board hereby orders that the costs and expenses of maintaining and operating the GHAD improvements within the La Vista development be absorbed by the property within that development.
- 5. The GHAD Board further confirms the assessment, as set forth in the Engineer's Report, and orders the levy of the assessment against the propertyin with the La Vista development as provided in that Engineer's Report.
- 6. The GHAD Board further orders that the amounts set forth in the Engineer's Report (including an annual adjustment to reflect the percentage change in the Consumer Price Index over the previous twelve month period), shall be assessed against the La Vista property within the Hayward GHAD at the time the City issues the residential building permits and for subsequent fiscal years.
- 7. The GHAD Board furthers directs the GHAD Manager to finalize the Engineer's Report consistent with this Resolution No. 16-06 and attach it to the official version of this Resolution as retained by GHAD Clerk.
- 8. The GHAD Board further orders that the assessment shall be levied and collected in the following manner:
- (a) The GHAD Clerk shall cause to be recorded a Notice of Assessment, in substantially the form attached as <u>Attachment B</u>, as provided for in Section 3114 of the California Streets and Highways Code, at which time the assessment shall attach as a lien upon the property.
- (b) Thereafter, the assessment shall be payable at the same time and in the same manner as general taxes on real property within the Hayward GHAD are payable.
- (c) All funds generated by the assessment, and all interest earned on the assessment, shall be segregated and deposited in separate account for the exclusive benefit of the Hayward GHAD, as directed by the Treasurer. Said funds shall not be deposited with or credited to the City or any of its departments, including the City Finance and Management agency or the City Treasury.

| 9. adoption. | This Resolution shall become effective in | nmediately upon its passage and |
|--|---|---------------------------------|
| HAYWARD, | CALIFORNIA, DECEMBER 13, 2016 | |
| PASSED BY AYES: NOES: ABSENT: EXCUSED: | THE FOLLOWING VOTE: | |
| | ATTEST: _ | |
| | | Clerk of the GHAD Board |
| | | |
| Attachments | Attachment A (Engineer's Report dated (Attachment B (Notice of Assessment) | October 17, 2016) |

3

ENGINEER'S REPORT

for

HAYWARD GEOLOGIC HAZARD ABATEMENT DISTRICT LA VISTA DEVELOPMENT HAYWARD, CALIFORNIA

October 17, 2016



TABLE OF CONTENTS

| | <u>Page</u> |
|-------|---|
| CER | TIFICATION OF FILING1 |
| I. | INTRODUCTION3 |
| II. | BACKGROUND3 |
| III. | GEOLOGIC HAZARD ABATEMENT DISTRICT BOUNDARIES3 |
| IV. | SERVICE LEVELS |
| V. | DESCRIPTION OF THE IMPROVEMENTS MAINTAINED BY THE GHAD5 |
| VI. | ASSESSMENT METHOD5 |
| VH. | ASSESSMENT - BUDGET6 |
| VIII. | PROPERTY OWNER OR DEVELOPER RESPONSIBILITIES7 |
| F | |
| EXH | IBIT A – Legal Description and Plat |
| EXH | IBIT B – Hayward GHAD Budget |



ENGINEER'S REPORT

HAYWARD GEOLOGIC HAZARD ABATEMENT DISTRICT

(Pursuant to the Public Resources Code of the State of California, Section 26500 et seq.)

CERTIFICATION OF FILING

The Hayward Geologic Hazard Abatement District ("GHAD") shall provide monitoring and maintenance of improvements related to geologic hazard management and other responsibilities as a landowner, within the La Vista Development in the Hayward GHAD and levies and collects assessments in order to perform its activities.

The GHAD responsibilities, which are the subject of this report and the Plan of Control, are defined as any activity necessary or incidental to the prevention, mitigation, abatement, or control of a geologic hazard, construction, maintenance, repair, or operation of improvement; or the issuance and servicing of bonds issued to finance any of the foregoing (Section 26505).

This report consists of eight parts, as follows:

- I. INTRODUCTION
- II. BACKGROUND
- III. GEOLOGIC HAZARD ABATEMENT DISTRICT DIAGRAM
- IV. SERVICE LEVELS
- V. DESCRIPTION OF GHAD-MAINTAINED IMPROVEMENTS
- VI. ASSESSMENT METHOD
- VII. ASSESSMENT LIMIT BUDGET PROJECTION
- VIII. PROPERTY OWNER OR DEVELOPER RESPONSIBILITIES



Hayward, California



ENGINEER'S REPORT

for

HAYWARD GEOLOGIC HAZARD ABATEMENT DISTRICT LA VISTA DEVELOPMENT HAYWARD, CALIFORNIA for the ESTABLISHMENT OF AN ASSESSMENT LIMIT

I. INTRODUCTION

The Hayward City Council formed the Hayward Geologic Hazard Abatement District ("GHAD" or "District") on March 1, 2016 (Resolution No. 16-030), under the authority of the California Public Resources Code, Division 17, Section 26500 et seq. Members of the Hayward City Council act as the Board of Directors of the GHAD.

II. BACKGROUND

The developer of the La Vista development ("Project") has submitted the Hayward GHAD Plan of Control — La Vista Development ("Plan of Control") that describes the GHAD's responsibilities to permanently monitor and maintain GHAD improvements within the GHAD and within Easement Areas "M" and "TBD". This Engineer's Report describes the establishment of an assessment level to fund GHAD activities necessary or incidental to geologic hazard mitigation, abatement and control.

III. GEOLOGIC HAZARD ABATEMENT DISTRICT BOUNDARIES

The boundaries for the GHAD are shown in the plats (Exhibit A) and legal description (Exhibit B).

IV. SERVICE LEVELS

The GHAD's activities are those that are necessary or incidental to the prevention, mitigation, abatement, or control of geologic hazards including construction, maintenance, repair, or operation of any improvement; and the issuance and servicing of bonds issued to finance any of the foregoing.

The GHAD provides for the administration and review of facilities within the budgeted limits, including the following services:

1. Oversight of GHAD operations, including reporting to the GHAD Board of Directors.



- 2. In conjunction with the County Assessor's Office, setting the annual levying of assessments on the property tax rolls.
- 3. Engagement of technical professionals to perform the monitoring duties as described in the Plan of Control.
- 4. Performance of GHAD maintenance activities in accordance with the Plan of Control. These maintenance activities include:
 - General maintenance of the surface drainage improvements within the GHAD Boundary and Easements "M" and "TBD", such as the concrete V-ditches. The GHAD is also responsible for general maintenance of storm drain inlets and outlets in open space, subdrain outlets, and risers. Inspection and maintenance of concrete-lined drainage ditches.
 - Monitoring and maintenance of measurement devices, such as piezometers, inclinometers, and tiltmeters, if any.
 - Maintenance of existing property line/boundary fencing.
 - Inspection and maintenance of surface water quality treatment, water quality pond, and detention basins within the Project.
 - Maintenance of retaining wall east of Alquire Parkway at the northwest corner of the Moita property.
 - Maintenance of two CDS water quality treatment units along Tennyson Road.
 - Maintenance of roads associated with the water quality pond and the detention basins.
 - Maintenance of roads/trails over public water mains on the GHAD owned parcels.
 - Maintenance of debris benches and walls.
 - Maintenance of subdrains, including, but not limited to, those shown on Appendix A, Figure 3.
 - Maintenance of storm drain inlets, outfalls and pipelines within the GHAD owned parcels and a portion of the public park area.
 - Maintenance of trails (other than City-owned public trails) within the GHAD owned parcels.



- Maintenance of slopes including Hayward Concentrated Fault Zone.
- Maintenance of vegetation control for fire suppression.
- Maintenance of slopes including subdrains and surface drainage within Easements "M" and "TBD".
- 5. The GHAD will also have maintenance, monitoring and repair responsibilities for slopes, which will include natural, reconstructed or partially reconstructed landslides.
- 6. Preparation of annual GHAD budgets and other documents and reports for consideration by the GHAD Board of Directors.

V. DESCRIPTION OF THE IMPROVEMENTS MAINTAINED BY THE GHAD

The GHAD-maintained improvements are described in the Plan of Control. In general, these improvements include water quality facilities; drainage systems, including concrete-lined ditches in developed areas and open space; open-space storm drain inlets and outlets; subdrains and outlets; retaining walls; access roadways; and improvements within Easements "M" and "TBD".

VI. ASSESSMENT METHOD

With the exception of Easements "M" and "TBD", the improvements and GHAD responsibilities described in Section V are distributed within the limits of the GHAD. The improvements described in this document will confer the following special benefits to the assessed parcels:

- 1. Protection from slope instability
- 2. Protection from erosion due to uncontrolled surface water
- 3. Protection of water quality
- 4. Protection from wild land fires associated due to unmanaged vegetation

The GHAD assessment is distributed among all residential property owners within the GHAD. The improvements and responsibilities listed in Section V provide specific benefits to the properties within the GHAD and the improvements are constructed for the benefit of those assessed and not the general public.

As listed above and in Section 7.0 of the Plan of Control, the GHAD will monitor and maintain non-irrigated vegetation management, slopes, surface and subsurface drainages within Easements "M" and "TBD". Although this area is outside the GHAD boundary, the maintenance of these facilities is necessary to reduce the potential for uncontrolled stormwater infiltration, erosion, and other potential geologic hazards that could affect properties and improvements within the Project.



Single-family residential lots are assessed as one unit. There are a total of 179 residential units within the Project. The total number of equivalent residential units within the GHAD was considered in light of the annual GHAD budget in developing the annual assessment amount. The Engineer hereby finds that residential properties within the GHAD receive substantially proportional special benefit.

A financial analysis was performed to provide a framework for an operating budget for the on-going abatement, mitigation, prevention and control of geologic hazards within the GHAD. In preparation of the budget, several factors were considered including:

- Site geology
- · Remedial grading
- Proximity of geologic hazards to proposed residences
- Improvements or structures
- Site access considerations
- Elements requiring routine maintenance, including:
 - 1. Surface drainage facilities
 - 2. Graded slopes
 - 3. Retaining walls
 - 4. Bioretention and detention basin facilities
 - 5. Trails and fire breaks

VII. ASSESSMENT - BUDGET

The purpose of this Engineer's Report is to establish the assessment level and the apportionment of the assessment within the GHAD as required under Proposition 218. The annual budget in each subsequent fiscal year will apprise the GHAD Board of Directors of the estimated budget for the upcoming year.

Based on the estimated expenses for on-going operations, and allowing for larger (approximately \$750,000) geologic events at 10-year intervals, a budget was prepared for the purpose of estimating initial assessment levels (Exhibit B).

The Engineer recommends an annual assessment limit for the GHAD of \$1,502.00 per single-residential unit (Fiscal Year 2016/17 dollars). The proposed initial assessment level will be automatically adjusted annually on June 30 to reflect the percentage change in the San Francisco-Oakland-San Jose Consumers Price Index for All Urban Consumers.

While the assumptions and estimated expenses listed in Exhibit B were used to determine the assessment levels for the GHAD, they do not represent the actual budget for any one year of the GHAD's operation, since assessment of the individual parcels will be based on the issuance of building permits, which will occur over a number of years. In addition, the Engineer anticipates that the projected expense amounts will be reached over time and that these amounts will be inflation-adjusted in the year that the expenses occur.



VIII. PROPERTY OWNER OR DEVELOPER RESPONSIBILITIES

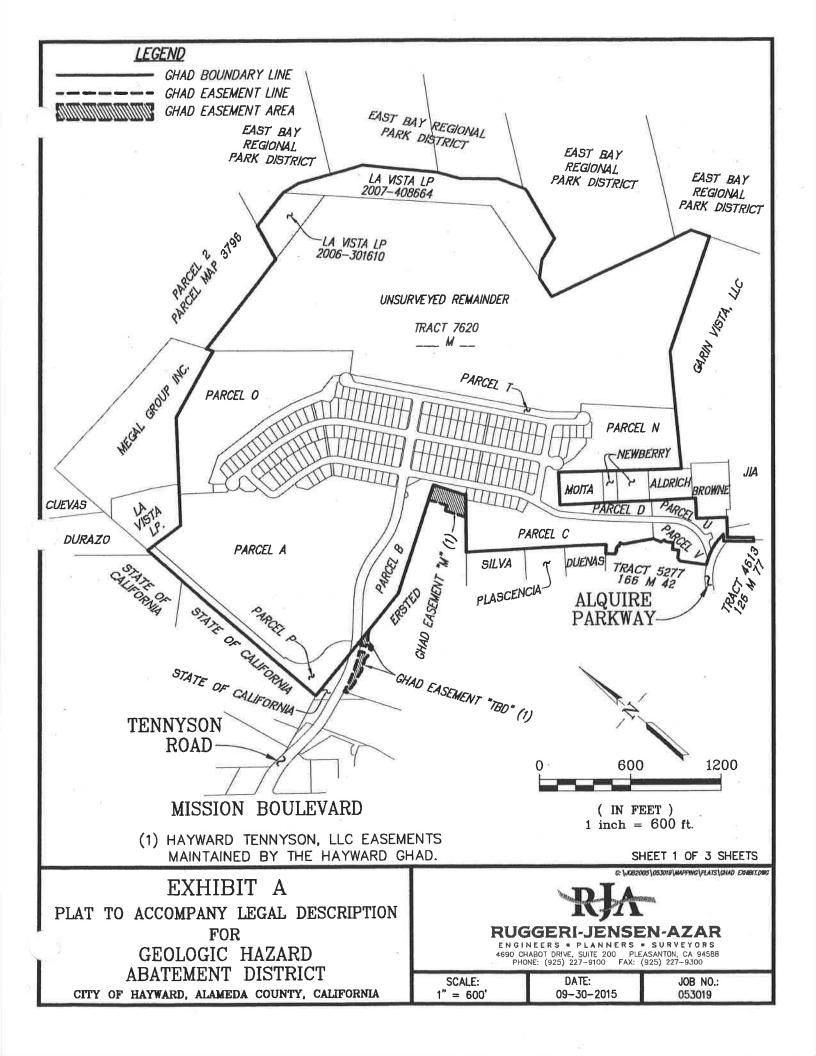
The property owner or developer of the Project is responsible for managing and maintaining the La Vista portion of the GHAD until the GHAD accepts responsibility for the GHAD Improvements as set forth in the Plan of Control. In addition, the property owner or developer is responsible for funding any necessary GHAD functions or business undertaken for the GHAD that the GHAD Officers or Board of Directors determine are necessary before the GHAD accepts the GHAD Improvements. If the property owner or developer fails to fund all or a portion of these costs, these costs shall be covered by the funds generated by and for the GHAD (i.e., through the assessment) and the developer shall be required to reimburse the GHAD for such costs before the GHAD can accept monitoring and maintenance responsibilities for the GHAD Improvements.

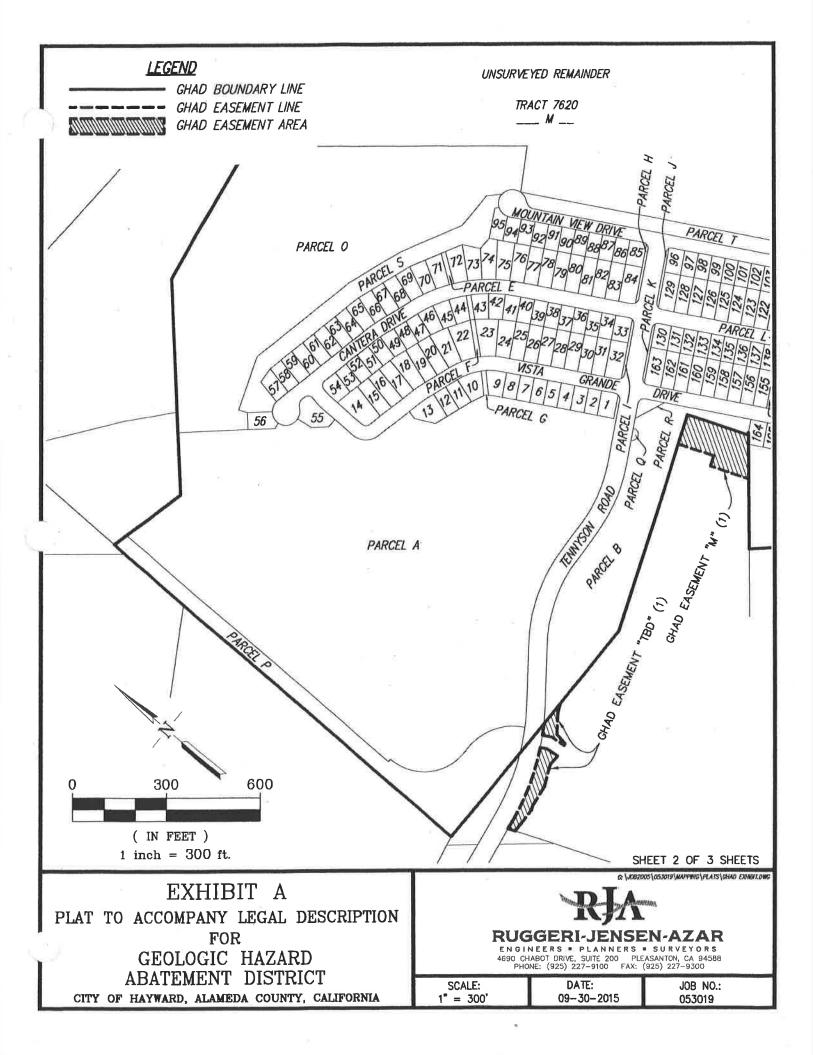
The GHAD may utilize funds generated by or for the GHAD to conduct any necessary GHAD functions or business for the GHAD before the GHAD accepts the GHAD improvements. Such functions and business can include periodic reporting to the GHAD Board of Directors and work performed by GHAD Officers to verify the GHAD is implemented in accordance with the Plan of Control and GHAD Law. Such an undertaking does not render the GHAD liable or responsible for the GHAD improvements during this period of time. The GHAD only becomes responsible for maintenance once the GHAD improvements are accepted by the GHAD in accordance with the requirements set forth in the Plan of Control.



EXHIBIT A

Legal Description and Plats to Accompany Legal Description





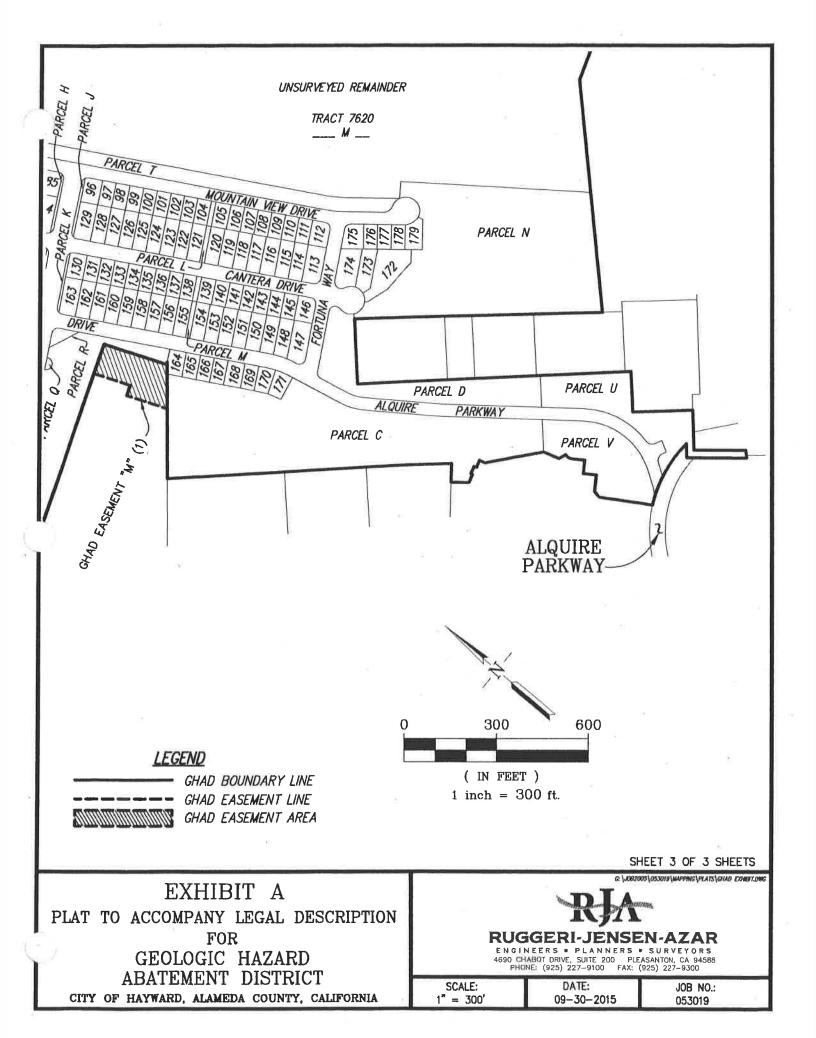


EXHIBIT "A"

| Real Property situate in the City of Hayward, County of Alameda, and State of California; and being all |
|---|
| of Lots 1 thru 179 & all of Parcels A thru V as created by that certain map entitled "Tract 7620" and |
| filed on and recorded in Book of Maps at pages through, Official |
| Records of said County, and all of the certain parcel described as Parcel Two in a Grant Deed to La Vista |
| L.P. recorded on August 7, 2006 under document number 2006-301610 Official Record of said County, |
| and all of that certain parcel of land described in the Grant Deed to La Vista L.P. recorded on November |
| 30, 2007 under document number 2007-408664 Official Records of said County. |
| |
| |
| End of Description |
| |
| · · |
| Prepared by: |
| |
| |
| e e |
| |
| Scott A. Shortlidge, L.S. 6441 |



EXHIBIT B

Hayward GHAD Budget

La Vista Development



EXHIBIT B Hayward Geologic Hazard Abatement District La Vista Development

Budget

ASSUMPTIONS

| Total Number of Single Family Residential Units | 179 |
|---|-----------|
| Annual Assessment per Unit (FY 2016/2017 Dollars) | \$1,502 |
| Annual Adjustment in Assessment (estimated) | 3.0% |
| Inflation (estimated) | 3.0% |
| Investment Earnings (estimated) | 4.5% |
| Frequency of Large-Scale Repair (years) | 10 |
| Cost of Large-Scale Repair (current \$) | \$750,000 |

ESTIMATED ANNUAL EXPENSES IN FY 2016/17 DOLLARS

| Administration and Management | | \$ 18,000 |
|---|--|--------------|
| Additional GHAD Staff, Memberships, Assessment Roll, and Budget | | \$ 9,250 |
| Site Monitoring Program | | \$ 10,250 |
| Slope Stabilization, Erosion, and Minor Repairs | | \$ 20,000 |
| Detention Basin Facility Maintenance | | \$ 15,300 |
| Sediment Removal - Concrete Structures | | \$ 12,500 |
| Vegetation Control – Open Space | | \$ 8,000 |
| Subdrain Maintenance | | \$ 500 |
| Trail and Fence Maintenance | | \$ 2,436 |
| Open Space Management – Conservation Easement Activities | | \$ 15,000 |
| Concrete lined Drainage Ditch Replacement | | \$ 20,000 |
| Detention Basin/Water Quality Improvement Replacement | | \$ 800 |
| Open Space Storm Drain Replacement | | \$ 13,800 |
| Retaining Wall, Fence, and Trail Replacement | | \$ 2,690 |
| Major Repair (Annualized) | | \$ 75,000 |
| Misc & Contingency (10%) | | \$ 14,853 |

Total \$238,379

NOTICE OF ASSESSMENT

| Pursuant to the requirements of Section 3114 of the Streets and Highways Code, the undersigned Clerk of the Hayward Geologic Hazard Abatement District State of California, hereby gives notice that a diagram and assessment were recorded in the office of the County Recorder of Alameda County as provided for in said section, more particularly described on that certain assessment diagram filed in accordance with the section in Book of Maps of Assessments and Community Facilities Districts at Page in the Office of the County Recorder of the County of Alameda and relating to the following described real property (commonly known as La Vista development): | | | | |
|---|--|--|--|--|
| The land referred to is situated in the County of Alameda, City of Oakland, State of California, and is described as follows: | | | | |
| Real Property situate in the City of Hayward, County of Alameda, and State of California; and being all of Lots 1 thru 179 and all Parcels A thru V as created by that certain map entitled "Tract 7620" and filed on and recorded in Book of Maps at pages through, Official Records of said County, and all of the certain parcel described as Parcel Two in a Grant Deed to La Vista L.P. recorded on August 7, 2006 under document number 2006-301610 Official Record of said County, and all of that certain parcel of land described in the Grant Deed to La Vista, L.P. recorded on November 30, 2007 under document 2007-408664 Official Records of said County. | | | | |
| Notice is further given that upon the recording of this notice in the Office of the County Recorder, the several assessments assessed on the lots, pieces and parcels shown on said filed assessment diagram shall become a lien upon the lots or portions of lots assessed respectively. | | | | |
| Reference is made to the assessment diagram and assessment roll recorded in the office of the County Recorder of Alameda County. | | | | |
| Dated: | | | | |
| Owner Notification: | | | | |
| | | | | |
| ATTEST: | | | | |