#### **OWNER'S STATEMENT**

THE UNDERSIGNED, KB HOMES, INC., DOES HEREBY STATE THAT THEY ARE THE OWNERS OF THE LAND DELINEATED AND EMBRACED WITHIN THE EXTERIOR BOUNDARY LINES OF THE HEREIN EMBODIED MAP ENTITLED "TRACT 8335", CITY OF HAYWARD, COUNTY OF ALAMEDA, CALIFORNIA" CONSISTING OF 7 SHEETS, THIS STATEMENT BEING ON SHEET ONE (1) THEREOF; THAT SAID OWNERS ACQUIRED TITLE TO SAID LAND BY VIRTUE OF THAT GRANT DEED RECORDED MARCH 5, 2018, AS INSTRUMENT NUMBER 2018044158, OFFICIAL RECORDS OF ALAMEDA COUNTY, CALIFORNIA, AND THAT SAID OWNERS HAVE CAUSED SAID MAP TO BE PREPARED FOR RECORD; AND THAT SAID OWNERS CONSENT TO THE PREPARATION AND FILING OF THIS MAP;

AND THE UNDERSIGNED DO HEREBY DEDICATE TO THE PUBLIC FOREVER, EASEMENTS WITH THE RIGHT OF INGRESS AND EGRESS FOR THE PURPOSE OF CONSTRUCTION AND MAINTENANCE OF APPLICABLE STRUCTURES AND APPURTENANCES UNDER, UPON AND OVER ANY AREA OR STRIP OF LAND DESIGNATED AS "PUE" (PUBLIC UTILITY EASEMENT), AS DELINEATED WITHIN THE EXTERIOR BOUNDARY OF THIS MAP; AND THAT SAID AREAS OR STRIPS OF LAND ARE TO BE KEPT OPEN AND FREE FROM BUILDINGS OR STRUCTURES OF ANY KIND, EXCEPT APPLICABLE UTILITY STRUCTURES, DRAINAGE FACILITIES, SEWER FACILITIES, WATER FACILITIES, IRRIGATION SYSTEMS, APPURTENANCES, AND LAWFUL FENCES;

AND THE UNDERSIGNED DO HEREBY DEDICATE EASEMENTS TO THE CITY OF HAYWARD FOR PUBLIC USE, THE AREAS DESIGNATED AS "WLE" (WATER LINE EASEMENT) FOR INGRESS AND EGRESS, CONSTRUCTION AND MAINTENANCE OF WATER SYSTEM FACILITIES INCLUDING WATER LINES AND APPURTENANCES THERETO: MAINTENANCE OF SAID WATER SYSTEM FACILITIES. WATER LINES AND APPURTENANCES THERETO SHALL BE THE RESPONSIBILITY OF THE CITY OF HAYWARD;

AND THE UNDERSIGNED DO HEREBY DEDICATE EASEMENTS TO THE CITY OF HAYWARD FOR PUBLIC USE, THE AREAS DESIGNATED "SSE" (SANITARY SEWER EASEMENT) FOR SANITARY SEWER PURPOSES, INCLUDING INGRESS AND EGRESS, CONSTRUCTION AND MAINTENANCE OF IMPROVEMENTS, STRUCTURES, AND APPURTENANCES, WHETHER COVERED OR OPEN AND FOR THE CLEARING OF OBSTRUCTIONS AND VEGETATION: MAINTENANCE OF SAID SEWER IMPROVEMENTS, STRUCTURES AND APPURTENANCES THERETO SHALL BE THE RESPONSIBILITY OF THE CITY OF HAYWARD:

AND THE UNDERSIGNED DO HEREBY DEDICATE EASEMENTS TO THE PUBLIC SOLELY FOR EMERGENCY VEHICLE ACCESS OVER, UPON AND ACROSS THOSE AREAS DESIGNATED "EVAE" (EMERGENCY VEHICLE ACCESS EASEMENT);

AND THE UNDERSIGNED DO HEREBY RESERVE THE PARCELS DESIGNATED AS PARCEL A, PARCEL B, PARCEL C, AND PARCEL E, INCLUSIVE, FOR ACCESS, OPEN SPACE, UTILITY DRAINAGE, WALL/FENCE MAINTENANCE AND LANDSCAPING PURPOSES. SAID PARCELS SHALL BE OWNED AND MAINTAINED IN ACCORDANCE WITH THE COVENANTS, CONDITIONS AND RESTRICTIONS GOVERNING TRACT 8335.

AND THE UNDERSIGNED DO HEREBY RESERVE THE AREA DESIGNATED AS PARCEL D (GRETA LANE) AS A PRIVATE STREET FOR INGRESS/EGRESS AND PARKING FOR THE BENEFIT OF ALL LOTS IN THIS SUBDIVISION. PRIVATE STREETS ARE NOT OFFERED FOR DEDICATION TO THE PUBLIC AND WILL BE OWNED AND MAINTAINED BY THE HOMEOWNERS ASSOCIATION OF TRACT 8335.

AND THE UNDERSIGNED DO HEREBY RESERVE AN EASEMENT FOR PRIVATE USE OVER THE AREAS DESIGNATED AS "PSDE" (PRIVATE STORM DRAIN EASEMENT) FOR INSTALLATION, OPERATION, USE, MAINTENANCE, REPAIR, REPLACEMENT, RELOCATION, RESTORATION AND REMOVAL OF STORM DRAIN SYSTEM SERVING THIS SUBDIVISION. SAID EASEMENTS SHALL BE OWNED AND MAINTAINED IN ACCORDANCE WITH THE COVENANTS, CONDITIONS AND RESTRICTIONS GOVERNING TRACT 8335.

AND THE UNDERSIGNED DO HEREBY RESERVE AN EASEMENT FOR PRIVATE USE OVER THE AREAS DESIGNATED AS "PIEE" (PRIVATE INGRESS EGRESS EASEMENT) FOR THE BENEFIT OF ALL LOTS IN THIS SUBDIVISION. SAID EASEMENTS SHALL BE OWNED AND MAINTAINED IN ACCORDANCE WITH THE COVENANTS, CONDITIONS AND RESTRICTIONS GOVERNING TRACT 8335.

THIS MAP SHOWS ALL EASEMENTS ON THE PREMISES, OR OF THE RECORD, UNLESS OTHERWISE NOTED.

IN WITNESS WHEREOF, THE UNDERSIGNED HAS CAUSED THIS STATEMENT AND THESE DEDICATIONS TO BE EXECUTED THIS DAY OF, 20
KB HOME SOUTH BAY INC., A CALIFORNIA CORPORATION
BY:
BY:
NAME (PRINT):

## TRACT 8335

CONSISTING OF 7 SHEETS

A SUBDIVISION FOR 35 CONDOMINIUM UNITS BEING A RE-SUBDIVISION OF PARCEL 1. PARCEL MAP 10498, FILED MARCH 5, 2018 IN BOOK 338 OF PARCEL MAPS AT PAGE 62-64 ALAMEDA COUNTY RECORDS CITY OF HAYWARD, ALAMEDA COUNTY, CALIFORNIA

#### Carlson, Barbee & Gibson, Inc.

CIVIL ENGINEERS • SURVEYORS • PLANNERS SAN RAMON, CALIFORNIA

SEPTEMBER 2018

#### OWNER'S ACKNOWLEDGMENT

STATE OF CALIFORNIA

A NOTARY PUBLIC OR OTHER OFFICER COMPLETING THIS CERTIFICATE VERIFIES ONLY THE IDENTITY OF THE INDIVIDUAL WHO SIGNED THE DOCUMENT TO WHICH THIS CERTIFICATE IS ATTACHED, AND NOT THE TRUTHFULNESS, ACCURACY, OR VALIDITY OF THAT DOCUMENT.

COUNTY OF ALAMEDA , BEFORE ME, , A NOTARY PUBLIC, WHO PROVED TO ME ON THE BASIS PERSONALLY APPEARED OF SATISFACTORY EVIDENCE TO BE THE PERSON(S) WHOSE NAME(S) IS/ARE SUBSCRIBED TO THE WITHIN INSTRUMENT AND ACKNOWLEDGED TO ME THAT HE/SHE/THEY EXECUTED THE SAME IN HIS/HER/THEIR

STATE OF CALIFORNIA THAT THE

AUTHORIZED CAPACITY(IES), AND THAT BY HIS/HER/THEIR SIGNATURE(S) ON THE INSTRUMENT THE

PERSON(S), OR THE ENTITY UPON BEHALF OF WHICH THE PERSON(S) ACTED, EXECUTED THE INSTRUMENT.

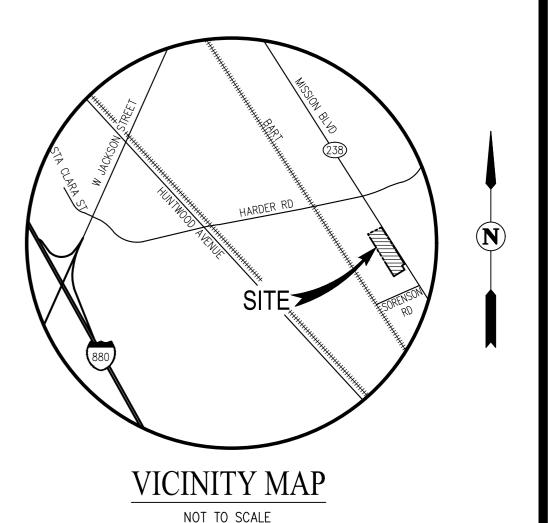
I CERTIFY UNDER PENALTY OF PERJURY UNDER THE LAWS OF THE FOREGOING PARAGRAPH IS TRUE AND CORRECT.
WITNESS MY HAND:
SIGNATURE:
NAME (PRINT):
PRINCIPAL COUNTY OF BUSINESS:
MY COMMISSION NUMBER:
MY COMMISSION EXPIRES:

#### SURVEYOR'S STATEMENT

THIS MAP WAS PREPARED BY ME OR UNDER MY DIRECTION AND IS BASED UPON A FIELD SURVEY IN CONFORMANCE WITH THE REQUIREMENTS OF THE SUBDIVISION MAP ACT AND LOCAL ORDINANCE AT THE REQUEST OF KB HOMES, INC., A CALIFORNIA CORPORATION IN MAY 2018. I HEREBY STATE THAT THAT ALL THE MONUMENTS ARE OF THE CHARACTER AND OCCUPY THE POSITIONS INDICATED OR THAT THEY WILL BE SET IN THOSE POSITIONS BEFORE JANUARY 2021, AND THAT THE MONUMENTS ARE, OR WILL BE, SUFFICIENT TO ENABLE THE SURVEY TO BE RETRACED. THE GROSS AREA WITHIN THIS MAP IS 2.00 ACRES MORE OR

DATE MARK H. WEHBER, PLS LS 7960





#### CLERK OF THE BOARD OF SUPERVISORS **STATEMENT**

, ANIKA CAMPBELL—BELTON, CLERK OF THE BOAF STATE OF CALIFORNIA, DO HEREBY CERTIFY, AS C	RD OF SUPERVISORS OF THE COUNTY OF ALAMEDA, CHECKED BELOW THAT:
ALL TAXES AND SPECIAL ASSESSMENTS CO THE TREASURER-TAX COLLECTOR OF THE COUN	LLECTED AS TAXES HAVE BEEN PAID AS CERTIFIED B'TY OF ALAMEDA.
N WITNESS WHEREOF, I HEREUNTO SET MY HAND	THIS DAY OF, 20
	ANIKA CAMPBELL—BELTON CLERK OF THE BOARD OF SUPERVISORS COUNTY OF ALAMEDA, CALIFORNIA
	BY:

## RECORDER'S STATEMENT

FILED FOR RECORD, THIS	DAY OF	, 20	_, AT	IN BOOK
OF MAPS, AT PAGE	, AT THE REQU	EST OF FIRST AMERICA	AN TITLE COMP	ANY.
		<u>STEVE MANN</u> COUNTY REC	<u>NING</u> CORDER IN AND	) FOR THE

COUNTY OF ALAMEDA, STATE OF CALIFORNIA

BY: DEPUTY COUNTY RECORDER

2492-000 SHEET 1 OF 7

# **TRACT 8335**

CONSISTING OF 7 SHEETS

A SUBDIVISION FOR 35 CONDOMINIUM UNITS
BEING A RE-SUBDIVISION OF PARCEL 1. PARCEL MAP 10498, FILED MARCH 5, 2018
IN BOOK 338 OF PARCEL MAPS AT PAGE 62-64
ALAMEDA COUNTY RECORDS

CITY OF HAYWARD, ALAMEDA COUNTY, CALIFORNIA

#### Carlson, Barbee & Gibson, Inc.

CIVIL ENGINEERS • SURVEYORS • PLANNERS SAN RAMON, CALIFORNIA

SEPTEMBER 2018

#### CITY ENGINEER'S STATEMENT

I, ALEX AMERI, INTERIM CITY ENGINEER OF THE CITY OF HAYWARD, DO HEREBY STATE THAT THE HEREIN EMBODIED FINAL MAP, ENTITLED "TRACT 8335", CITY OF HAYWARD, ALAMEDA COUNTY, CALIFORNIA, CONSISTING OF 7 SHEETS, THIS STATEMENT BEING ON SHEET 2 THEREOF; HAS BEEN EXAMINED AND THAT THE SUBDIVISION, AS SHOWN UPON SAID MAP, IS SUBSTANTIALLY THE SAME AS SAID SUBDIVISION APPEARED ON THE APPROVED OR CONDITIONALLY APPROVED TENTATIVE MAP AND ANY APPROVED AMENDMENTS THEREOF; AND THAT ALL PROVISIONS OF THE SUBDIVISION MAP ACT OF THE STATE OF CALIFORNIA AND AMENDMENTS THERETO, AND ANY LOCAL ORDINANCES APPLICABLE AT THE TIME OF APPROVAL OF THE TENTATIVE MAP HAVE BEEN COMPLIED WITH.

IN WITNESS WHEREOF, I HEREUNTO SET MY HAND THIS \_\_\_\_\_ DAY OF\_\_\_\_\_, 20\_\_\_\_.



ALEX AMERI, RCE NO. 40155 INTERIM CITY ENGINEER, CITY OF HAYWARD ALAMEDA COUNTY, STATE OF CALIFORNIA

#### CITY SURVEYOR'S STATEMENT

I, DAN S. SCOTT III, CITY SURVEYOR HAVING BEEN AUTHORIZED TO PERFORM THE FUNCTIONS OF THE CITY SURVEYOR OF THE CITY OF HAYWARD, COUNTY OF ALAMEDA, STATE OF CALIFORNIA, DO HEREBY CERTIFY THAT I HAVE EXAMINED THE HEREIN EMBODIED FINAL MAP ENTITLED "TRACT 8335", CITY OF HAYWARD, ALAMEDA COUNTY, CALIFORNIA:

I AM SATISFIED THAT THE SURVEY DATA SHOWN THEREIN IS TECHNICALLY CORRECT.

IN WITNESS WHEREOF, I HEREUNTO SET MY HAND THIS \_\_\_\_\_ DAY OF\_\_\_\_\_, 20\_\_\_\_\_



DAN S. SCOTT III, PLS 7840 CITY SURVEYOR, CITY OF HAYWARD ALAMEDA COUNTY, STATE OF CALIFORNIA

#### CITY CLERK'S STATEMENT

I, MIRIAM LENS, CITY CLERK AND CLERK OF THE COUNCIL OF THE CITY OF HAYWARD, ALAMEDA COUNTY, STATE OF CALIFORNIA, DO HEREBY CERTIFY THAT THE HEREIN EMBODIED FINAL MAP ENTITLED, "TRACT 8335", CONSISTING OF 7 SHEETS, THIS STATEMENT BEING ON SHEET 2 THEREOF, WAS PRESENTED TO SAID COUNCIL, AS PROVIDED BY LAW, AT A REGULAR MEETING HELD ON THIS \_\_\_\_\_\_ DAY OF \_\_\_\_\_\_\_, 20 , AND THAT SAID COUNCIL DID THEREUPON , BY RESOLUTION NUMBER \_\_\_\_\_\_, PASSED AND ADOPTED AT SAID MEETING, AND ACCEPTED ON BEHALF OF THE PUBLIC THE EASEMENTS OFFERED FOR DEDICATION AS "PUE" (PUBLIC UTILITY EASEMENT), "WLE" (WATER LINE EASEMENT), "SSE" (SANITARY SEWER EASEMENT), AND "EVAE" (EMERGENCY VEHICLE ACCESS EASEMENT).

IN WITNESS WHEREOF, I HEREUNTO SET MY HAND THIS \_\_\_\_\_\_ DAY OF\_\_\_\_\_, 20\_\_\_\_\_.

MIRIAM LENS, CITY CLERK AND CLERK OF THE COUNCIL OF THE CITY OF HAYWARD, ALAMEDA COUNTY, STATE OF CALIFORNIA

## SOIL / GEOTECHNICAL REPORT NOTE

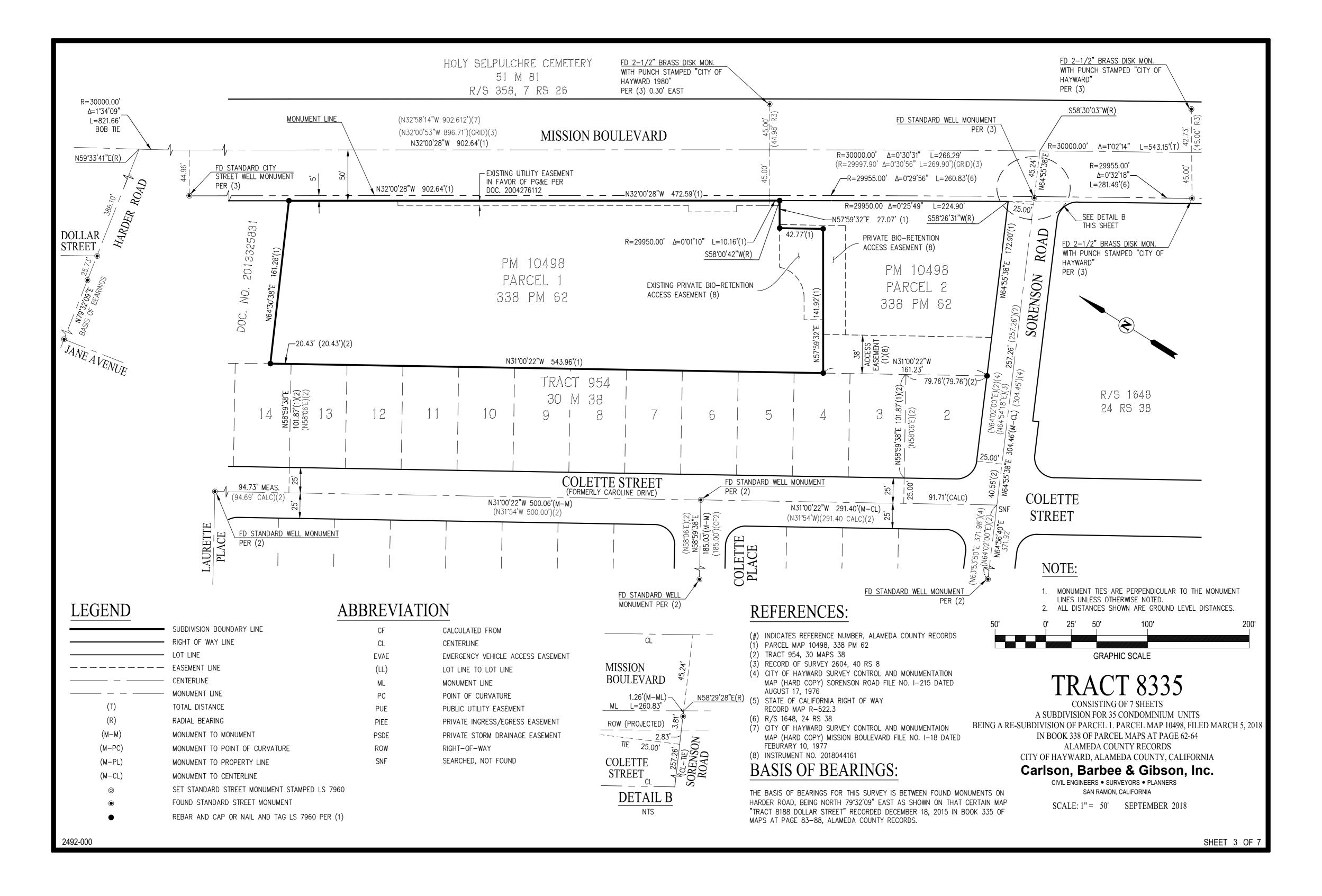
A SOILS REPORT ON THIS PROPERTY HAS BEEN PREPARED BY STEVENS FERRONE & BAILEY ENGINEERING COMPANY, INC. ENTITLED "GEOLOGICAL INVESTIGATION TELLES PROPERTY RESIDENTIAL DEVELOPMENT", SFB PROJECT NO. 104–126 DATED MARCH 4, 2016, WHICH HAS BEEN FILED WITH THE CITY OF HAYWARD.

#### **OMITTED SIGNATURES**

IN ACCORDANCE WITH SECTION 66436 OF THE SUBDIVISION MAP ACT, THE SIGNATURES OF THE FOLLOWING HOLDERS OF RIGHTS OF WAY OR EASEMENTS, WHICH CANNOT RIPEN INTO FEE, HAVE BEEN OMITTED:

1. PACIFIC GAS AND ELECTRIC COMPANY: INSTRUMENT NUMBER 2004-276112, ALAMEDA COUNTY RECORDS.

2492-000 SHEET 2 OF 7



#### HOLY SEPULCHRE CEMETARY 51 M 81 R/S 358, 7 RS 26

# **TRACT 8335**

A SUBDIVISION FOR 35 CONDOMINIUM UNITS

BEING A RE-SUBDIVISION OF PARCEL 1. PARCEL MAP 10498, FILED MARCH 5, 2018

IN BOOK 338 OF PARCEL MAPS AT PAGE 62-64 ALAMEDA COUNTY RECORDS

CITY OF HAYWARD, ALAMEDA COUNTY, CALIFORNIA

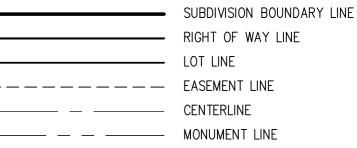
#### Carlson, Barbee & Gibson, Inc.

CIVIL ENGINEERS • SURVEYORS • PLANNERS SAN RAMON, CALIFORNIA

SCALE: 1" = 40' SEPTEMBER 2018



#### LEGEND



SHEET LIMIT TOTAL DISTANCE

(R) RADIAL BEARING (M-M)MONUMENT TO MONUMENT

(M-PC)MONUMENT TO POINT OF CURVATURE (M-PL)MONUMENT TO PROPERTY LINE

(M-CL)MONUMENT TO CENTERLINE SET STANDARD STREET MONUMENT STAMPED LS 7960 FOUND STANDARD STREET MONUMENT

> REBAR AND CAP OR NAIL AND TAG LS 7960 PER (1) SHEET NUMBER

ABBREVIATION

CF	${\tt CALCULATED}$	FRC
CL	CENTERLINE	

EVAE EMERGENCY VEHICLE ACCESS EASEMENT

(LL) LOT LINE TO LOT LINE MLMONUMENT LINE

PUE PUBLIC UTILITY EASEMENT

PIEE PRIVATE INGRESS/EGRESS EASEMENT **PSDE** PRIVATE STORM DRAINAGE EASEMENT

ROW RIGHT-OF-WAY

SEARCHED, NOT FOUND SNF SSE SANITARY SEWER EASEMENT

WLE WATER LINE EASEMENT

MISSION BOULEVARD PARCEL A-- PARCEL E 2013325831 PM 10498 PARCEL 2 6GRETA (5)GRETA LANE NO |338 PM 62 PARCEL PARCEL B 13 12 TRACT 954 30 M 38

### BASIS OF BEARINGS:

THE BASIS OF BEARINGS FOR THIS SURVEY IS BETWEEN FOUND MONUMENTS ON HARDER ROAD, BEING NORTH 79°32'09" EAST AS SHOWN ON THAT CERTAIN MAP "TRACT 8188 DOLLAR STREET" RECORDED DECEMBER 18, 2015 IN BOOK 335 OF MAPS AT PAGE 83-88, ALAMEDA COUNTY RECORDS.

NOTE:

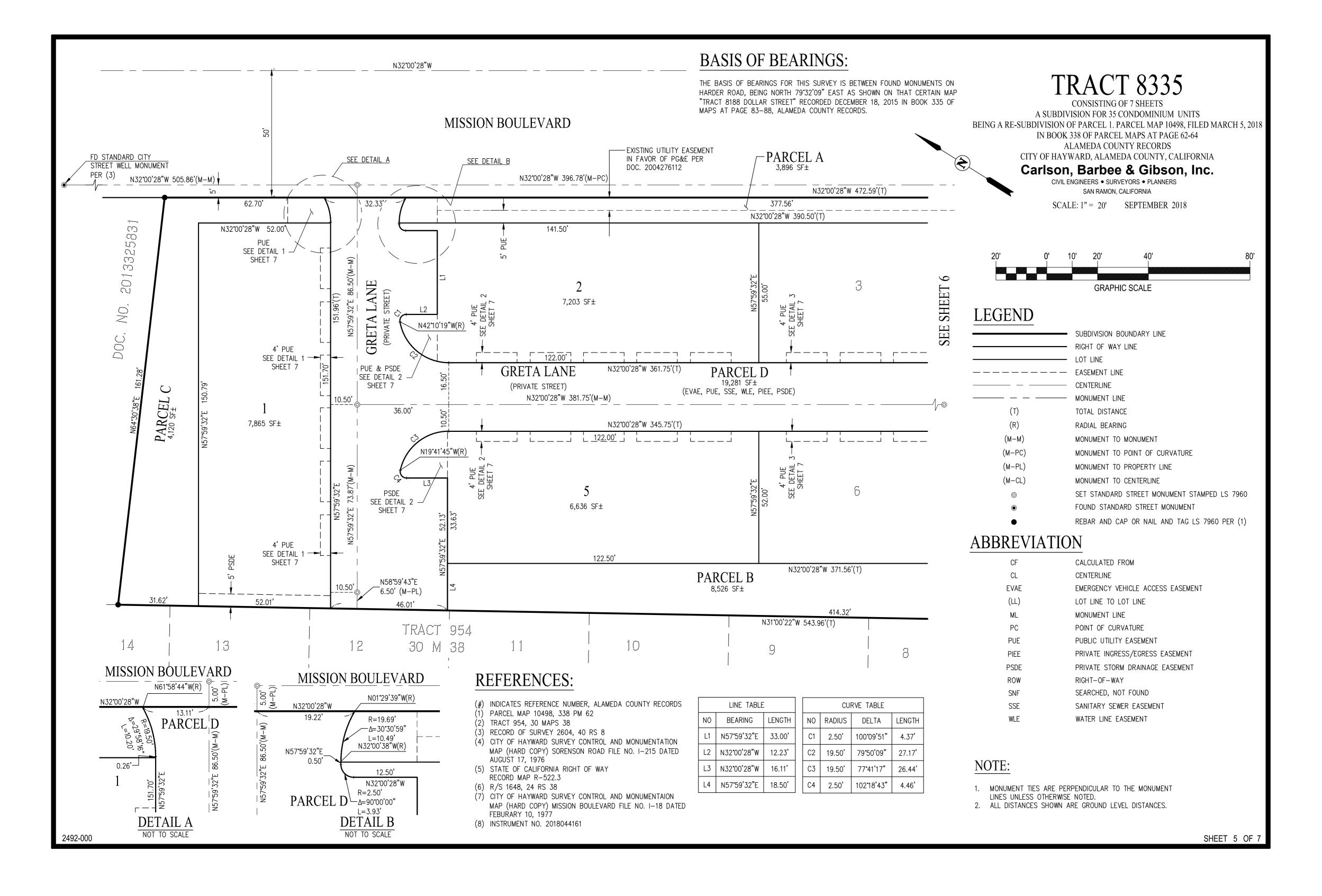
MONUMENT TIES ARE PERPENDICULAR TO THE MONUMENT

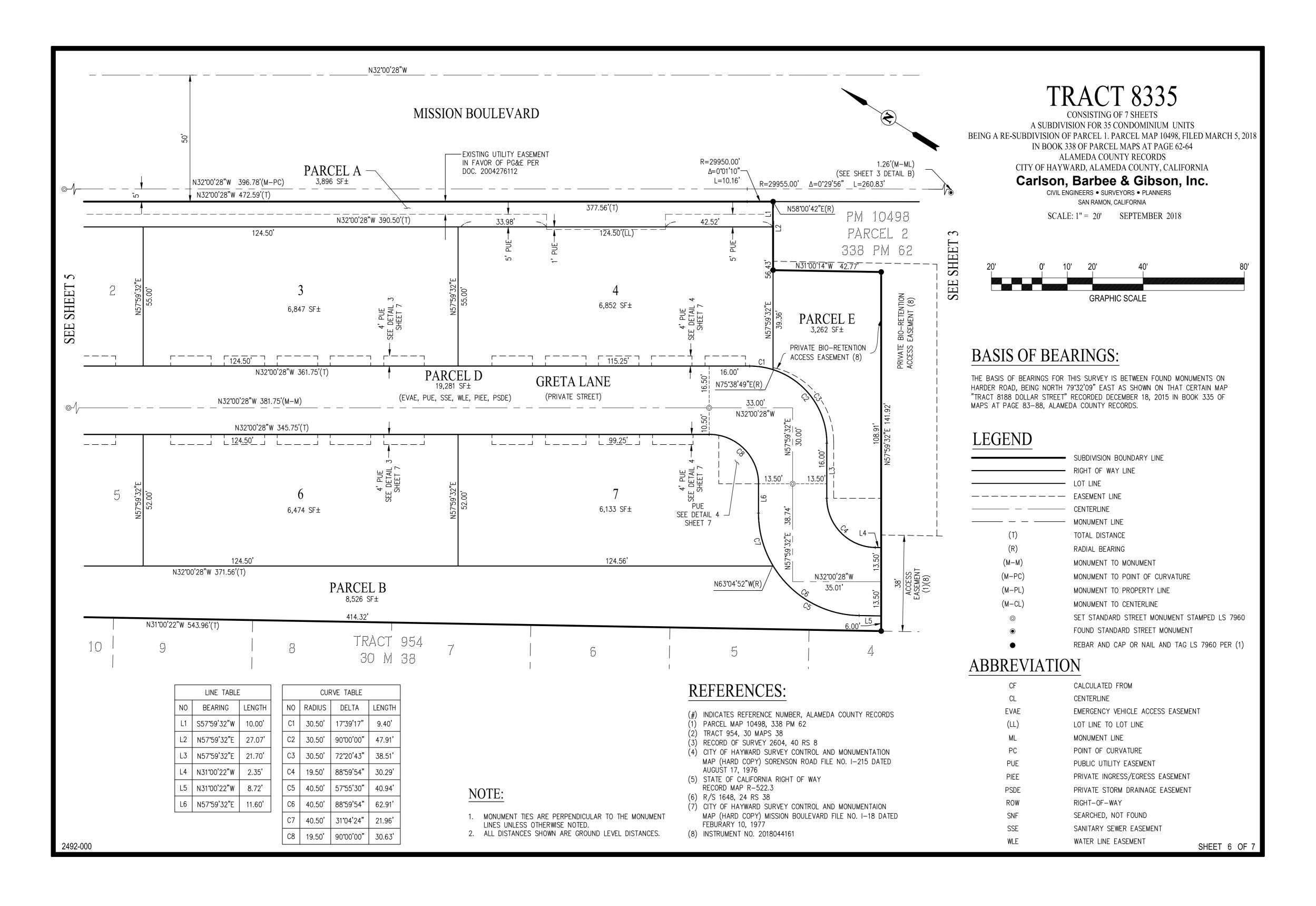
2. ALL DISTANCES SHOWN ARE GROUND LEVEL DISTANCES.

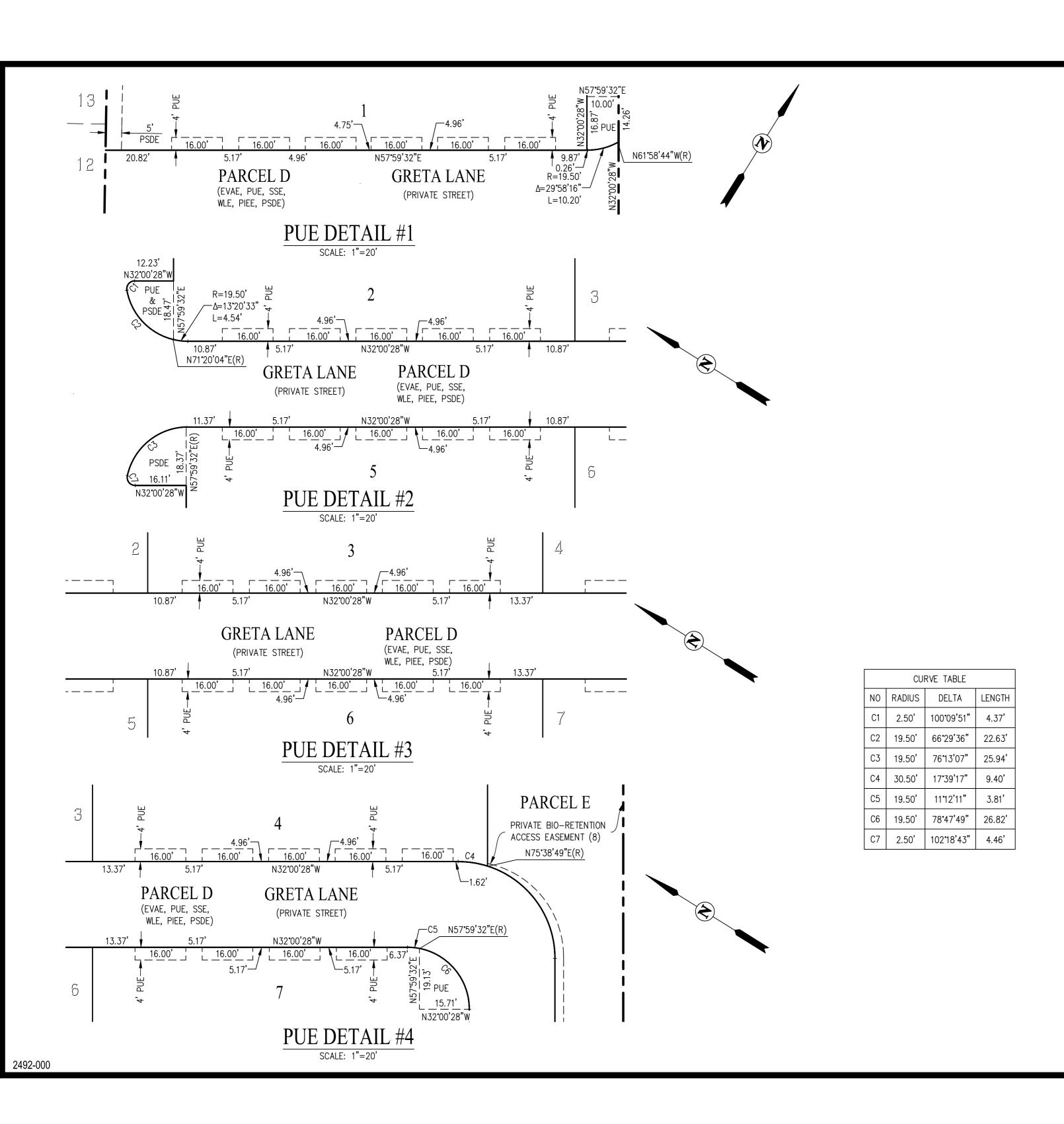
LINES UNLESS OTHERWISE NOTED.

### **REFERENCES:**

- (#) INDICATES REFERENCE NUMBER, ALAMEDA COUNTY RECORDS
- (1) PARCEL MAP 10498, 338 PM 62
- (2) TRACT 954, 30 MAPS 38
- (3) RECORD OF SURVEY 2604, 40 RS 8
- (4) CITY OF HAYWARD SURVEY CONTROL AND MONUMENTATION MAP (HARD COPY) SORENSON ROAD FILE NO. I-215 DATED AUGUST 17, 1976
- (5) STATE OF CALIFORNIA RIGHT OF WAY RECORD MAP R-522.3
- (6) R/S 1648, 24 RS 38
- (7) CITY OF HAYWARD SURVEY CONTROL AND MONUMENTAION MAP (HARD COPY) MISSION BOULEVARD FILE NO. I-18 DATED FEBURARY 10, 1977
- (8) INSTRUMENT NO. 2018044161







# **TRACT 8335**

A SUBDIVISION FOR 35 CONDOMINIUM UNITS

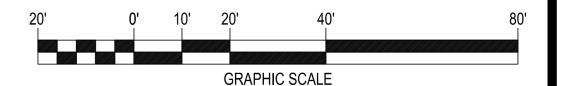
BEING A RE-SUBDIVISION OF PARCEL 1. PARCEL MAP 10498, FILED MARCH 5, 2018 IN BOOK 338 OF PARCEL MAPS AT PAGE 62-64

ALAMEDA COUNTY RECORDS CITY OF HAYWARD, ALAMEDA COUNTY, CALIFORNIA

#### Carlson, Barbee & Gibson, Inc.

CIVIL ENGINEERS • SURVEYORS • PLANNERS SAN RAMON, CALIFORNIA

SCALE: 1" = 20' SEPTEMBER 2018



## BASIS OF BEARINGS:

THE BASIS OF BEARINGS FOR THIS SURVEY IS BETWEEN FOUND MONUMENTS ON HARDER ROAD, BEING NORTH 79°32'09" EAST AS SHOWN ON THAT CERTAIN MAP "TRACT 8188 DOLLAR STREET" RECORDED DECEMBER 18, 2015 IN BOOK 335 OF MAPS AT PAGE 83-88, ALAMEDA COUNTY RECORDS.

## **LEGEND**

<del></del>			
	SUBDIVISION BOUNDARY LINE		
	RIGHT OF WAY LINE		
	LOT LINE		
	EASEMENT LINE		
	CENTERLINE		
	MONUMENT LINE		
(T)	TOTAL DISTANCE		
(R)	RADIAL BEARING		
(M-M)	MONUMENT TO MONUMENT		
(M-PC)	MONUMENT TO POINT OF CURVATURE		
(M-PL)	MONUMENT TO PROPERTY LINE		
(M-CL)	MONUMENT TO CENTERLINE		
©	SET STANDARD STREET MONUMENT STAMPED LS 7960		
•	FOUND STANDARD STREET MONUMENT		
•	REBAR AND CAP OR NAIL AND TAG LS 7960 PER (1)		
ABBREVIATION			

CF	CALCULATED FROM			
CL	CENTERLINE			
EVAE	EMERGENCY VEHICLE ACCESS EASEMEN	1T		
(LL)	LOT LINE TO LOT LINE			
ML	MONUMENT LINE			
PC	POINT OF CURVATURE			
PUE	PUBLIC UTILITY EASEMENT			
PIEE	PRIVATE INGRESS/EGRESS EASEMENT			
PSDE	PRIVATE STORM DRAINAGE EASEMENT			
ROW	RIGHT-OF-WAY			
SNF	SEARCHED, NOT FOUND			
SSE	SANITARY SEWER EASEMENT			
WLE	WATER LINE EASEMENT	SHEET	7	OF 7