TRACT 8428 **SOHAY**

OWNER'S STATEMENT

THE UNDERSIGNED, SOHAY-HAYWARD, L.P., DOES HEREBY STATE THAT THEY ARE THE OWNERS OF THE LAND DELINEATED AND EMBRACED WITHIN THE EXTERIOR BOUNDARY LINES OF THE HEREIN EMBODIED MAP ENTITLED "TRACT 8428 SOHAY", CITY OF HAYWARD, COUNTY OF ALAMEDA, CALIFORNIA" CONSISTING OF 11 SHEETS, THIS STATEMENT BEING ON SHEET ONE (1) THEREOF; THAT SAID OWNERS ACQUIRED TITLE TO SAID LAND BY VIRTUE OF THAT GRANT DEED RECORDED AUGUST 3, 2018, AS INSTRUMENT NUMBER 2018152492 AND GRANT DEED RECORDED AUGUST 3, 2018 AS INSTRUMENT NUMBER 2018152493, BOTH OF OFFICIAL RECORDS OF ALAMEDA COUNTY, CALIFORNIA, AND THAT SAID OWNERS HAVE CAUSED SAID MAP TO BE PREPARED FOR RECORD: AND THAT SAID OWNERS CONSENT TO THE PREPARATION AND FILING OF THIS MAP;

AND THE UNDERSIGNED DO HEREBY DEDICATE IN FEE TO THE CITY OF HAYWARD THE PARCEL OF LAND DESIGNATED AS PARCEL J;

AND THE UNDERSIGNED DO HEREBY DEDICATE TO THE PUBLIC FOREVER AN EASEMENT FOR THE USE AND PURPOSE OF PUBLIC STREETS, THE PARCEL OF LAND LYING WITHIN THE BOUNDARY OF TRACT 8428 SOHAY DESIGNATED AS VALLE VISTA AVENUE DEDICATION AND DIXON STREET DEDICATION.

AND THE UNDERSIGNED DO HEREBY DEDICATE TO THE PUBLIC FOREVER, EASEMENTS WITH THE RIGHT OF INGRESS AND EGRESS FOR THE PURPOSE OF CONSTRUCTION AND MAINTENANCE OF APPLICABLE STRUCTURES AND APPURTENANCES UNDER, UPON AND OVER ANY AREA OR STRIP OF LAND DESIGNATED AS "PUE" (PUBLIC UTILITY EASEMENT), AS DELINEATED WITHIN THE EXTERIOR BOUNDARY OF THIS MAP; AND THAT SAID AREAS OR STRIPS OF LAND ARE TO BE KEPT OPEN AND FREE FROM BUILDINGS OR STRUCTURES OF ANY KIND, EXCEPT APPLICABLE UTILITY STRUCTURES, DRAINAGE FACILITIES, SEWER FACILITIES, WATER FACILITIES, IRRIGATION SYSTEMS, APPURTENANCES, AND LAWFUL FENCES;

AND THE UNDERSIGNED DO HEREBY DEDICATE EASEMENTS TO THE CITY OF HAYWARD FOR PUBLIC USE, THE AREAS DESIGNATED AS "WLE" (WATER LINE EASEMENT) FOR INGRESS AND EGRESS. CONSTRUCTION AND MAINTENANCE OF WATER SYSTEM FACILITIES INCLUDING WATER LINES AND APPURTENANCES THERETO: MAINTENANCE OF SAID WATER SYSTEM FACILITIES. WATER LINES AND APPURTENANCES THERETO SHALL BE THE RESPONSIBILITY OF THE CITY OF HAYWARD;

AND THE UNDERSIGNED DO HEREBY DEDICATE EASEMENTS TO THE CITY OF HAYWARD FOR PUBLIC USE, THE AREAS DESIGNATED AS "SSE" (SANITARY SEWER EASEMENT) FOR SANITARY SEWER PURPOSES, INCLUDING INGRESS AND EGRESS, CONSTRUCTION AND MAINTENANCE OF IMPROVEMENTS, STRUCTURES, AND APPURTENANCES, WHETHER COVERED OR OPEN AND FOR THE CLEARING OF OBSTRUCTIONS AND VEGETATION; MAINTENANCE OF SAID SEWER IMPROVEMENTS, STRUCTURES AND APPURTENANCES THERETO SHALL BE THE RESPONSIBILITY OF THE CITY OF HAYWARD;

AND THE UNDERSIGNED DO HEREBY DEDICATE EASEMENTS TO THE PUBLIC SOLELY FOR EMERGENCY VEHICLE ACCESS OVER, UPON AND ACROSS THOSE AREAS DESIGNATED AS "EVAE" (EMERGENCY VEHICLE ACCESS EASEMENT);

AND THE UNDERSIGNED DO HEREBY DEDICATE TO THE PUBLIC FOREVER, EASEMENTS WITH THE RIGHT OF INGRESS AND EGRESS FOR ACCESS PURPOSES UPON AND OVER ANY AREA OR STRIP OF LAND DESIGNATED AS AS "PAE" (PUBLIC ACCESS EASEMENT). SAID EASEMENT TO BE KEPT OPEN AND FREE FROM BUILDINGS AND STRUCTURES OF ANY KIND EXCEPT UNDERGROUND UTILITY STRUCTURES WHICH DO NOT CONFLICT WITH THE PURPOSES OF THE EASEMENT.

AND THE UNDERSIGNED DO HEREBY RESERVE THE PARCEL LABELED PARCEL F, PARCEL G AND PARCEL H FOR ACCESS, OPEN SPACE, UTILITY, DRAINAGE, WALL/FENCE MAINTENANCE, STORM WATER TREATMENT, AND LANDSCAPING PURPOSES. SAID PARCELS SHALL BE OWNED AND MAINTAINED IN ACCORDANCE WITH THE COVENANTS. CONDITIONS AND RESTRICTIONS GOVERNING TRACT 8428:

AND THE UNDERSIGNED DO HEREBY RESERVE PARCEL L FOR PUBLIC PARK PURPOSES, TO BE CONVEYED IN FEE TO HAYWARD AREA RECREATION AND PARK DISTRICT BY SEPARATE INSTRUMENT. IN ACCORDANCE WITH THE IRREVOCABLE OFFER TO DEDICATE (PARK PARCEL) AS DESCRIBED IN THE DOCUMENT RECORDED AUGUST 3, 2018 UNDER RECORDER'S SERIES NUMBER 2018152498;

AND THE UNDERSIGNED DO HEREBY RESERVE THE PARCEL LABELED PARCEL I FOR DRAINAGE PURPOSES, TO BE CONVEYED IN FEE TO ALAMEDA COUNTY FLOOD CONTROL & WATER CONSERVATION DISTRICT BY SEPARATE INSTRUMENT. IN ACCORDANCE WITH THE OFFER OF DEDICATION FOR ACFC CHANNEL AND INCIDENTS AS DESCRIBED IN THE DOCUMENT RECORDED AUGUST 3, 2018 UNDER RECORDER'S SERIES NUMBER 2018152497;

AND THE UNDERSIGNED DO HEREBY RESERVE THE PARCELS LABELED PARCEL B, PARCEL C, PARCEL D AND PARCEL E, FOR THE PURPOSES OF PRIVATE STREETS, PARKING AND DRIVEWAYS; SAID PARCELS HEREBY CONSTITUTES PRIVATE INGRESS/EGRESS EASEMENT (PIEE) AND PRIVATE STORM DRAINAGE EASEMENTS (PSDE) FOR THE BENEFIT OF ALL THE LOTS AND PARCELS WITHIN THIS MAP; MAINTENANCE OF SAID PARCEL SHALL BE THE RESPONSIBILITY OF SAID HOMEOWNER'S ASSOCIATION IN ACCORDANCE WITH THE RESTRICTIONS GOVERNING THIS SUBDIVISION; SAID PARCELS ARE NOT OFFERED FOR DEDICATION TO THE PUBLIC.

AND THE UNDERSIGNED DO HEREBY RESERVE AN EASEMENT WITH THE RIGHT OF INGRESS AND EGRESS FOR MAINTENANCE PURPOSES DESIGNATED AS A "MAE" (MAINTENANCE ACCESS EASEMENT) OVER PARCEL J FOR THE BENEFIT OF PARCEL I, TO BE CONVEYED TO ALAMEDA COUNTY FLOOD CONTROL & WATER CONSERVATION DISTRICT BY SEPARATE INSTRUMENT.

AND THE UNDERSIGNED DO HEREBY RESERVE AN EASEMENT DESIGNATED AS "NO BUILD" OVER PARCEL J FOR THE BENEFIT OF PARCEL K. SAID EASEMENT TO BE KEPT OPEN AND FREE FROM BUILDING AND STRUCTURES OF ANY KIND EXCEPT UNDERGROUND UTILITY STRUCTURES WHICH DO NOT CONFLICT WITH THE PURPOSES OF SAID EASEMENT.

CONSISTING OF 11 SHEETS

FOR 110 CONDOMINIUM UNITS BEING A SUBDIVISION OF PARCEL 4, 6 THROUGH 11 AS DESCRIBED IN THE GRANT DEED RECORDED UNDER INSTRUMENT NUMBER 2018152492 TOGETHER WITH THAT CERTAIN GRANT DEED RECORDED UNDER INSTRUMENT NUMBER 2018152493. BOTH OF OFFICIAL RECORDS OF ALAMEDA COUNTY. CITY OF HAYWARD, CALIFORNIA

Carlson, Barbee & Gibson, Inc.

CIVIL ENGINEERS • SURVEYORS • PLANNERS SAN RAMON • WEST SACRAMENTO

NOVEMBER 2018

OWNER'S STATEMENT CONTINUE

			SES, OR OF THE RECORD, UNLESS OTHERWISE NOTED. USED THIS STATEMENT AND THESE DEDICATIONS TO					
BE E	XECUTED THIS	DAY OF	, 20					
SOHA	SOHAY-HAYWARD, L.P., A DELAWARE LIMITED PARTNERSHIP							
BY:	BY: NP-HS LOJV GP II, LLC, A DELAWARE LIMITED LIABILITY COMPANY GENERAL PARTNER							
BY:	NP-HS LOT OPTION SOLE MEMBER	N JOINT VENTURE II, LLC,	A DELAWARE LIMITED LIABILITY COMPANY					
BY:	BY: HEARTHSTONE PROFESSIONALS — PI, L.P., A DELAWARE LIMITED PARTNERSHIP							
BY: _	STEVEN C. PORATH AUTHORIZED PERSO							
OV	VNER'S A	CKNOWLED	OGMENT					
IDEN	ITITY OF THE INDIVID	UAL WHO SIGNED THE DO	IG THIS CERTIFICATE VERIFIES ONLY THE DOCUMENT TO WHICH THIS CERTIFICATE IS ACY, OR VALIDITY OF THAT DOCUMENT.					
	OF CALIFORNIA } TY OF ALAMEDA }							
ON _		, BEFORE M	E,, A NOTARY PUBLIC,, WHO PROVED TO ME ON THE BASIS					
OF SA INSTRI AUTHO	ATISFACTORY EVIDENO UMENT AND ACKNOW ORIZED CAPACITY(IES	CE TO BE THE PERSON(S) LEDGED TO ME THAT HE,), AND THAT BY HIS/HEF	WHO PROVED TO ME ON THE BASIS) WHOSE NAME(S) IS/ARE SUBSCRIBED TO THE WITHIN /SHE/THEY EXECUTED THE SAME IN HIS/HER/THEIR R/THEIR SIGNATURE(S) ON THE INSTRUMENT THE CH THE PERSON(S) ACTED, EXECUTED THE INSTRUMENT.					
		OF PERJURY UNDER THI TRUE AND CORRECT.	E LAWS OF THE STATE OF CALIFORNIA THAT THE					
WITNE	SS MY HAND:							
SIGNA	TURE:							
NAME	(PRINT):							
PRINC	IPAL COUNTY OF BU	SINESS:						
MY C	OMMISSION NUMBER:							
MY C	OMMISSION EXPIRES:							
OP	TIONEE'S	STATEMEN	NT					
201815			EMENT RECORDED ON AUGUST 03, 2018 (INSTRUMENT NO. REBY JOIN IN AND CONSENT TO THE FOREGOING					
WILLIAN	M LYON HOMES, INC.	, A CALIFORNIA CORPORA	ATION					
BY: _			BY:					
NAME	(PRINT):		NAME (PRINT):					
TITLE:			TITLE:					
DATE:			DATE					

DATE:

OPTIONEE'S ACKNOWLEDGMENT

ON	ıK
OF SATISFACTORY EVIDENCE TO BE THE PERSON(S) WHOSE NAME(S) IS/ARE SUBSCRIBED TO THE WITHIN INSTRUMENT AND ACKNOWLEDGED TO ME THAT HE/SHE/THEY EXECUTED THE SAME IN HIS/HER/THEIR AUTHORIZED CAPACITY(IES), AND THAT BY HIS/HER/THEIR SIGNATURE(S) ON THE INSTRUMENT THE PERSON(S), OR THE ENTITY UPON BEHALF OF WHICH THE PERSON(S) ACTED, EXECUTED THE INSTRUMENT. I CERTIFY UNDER PENALTY OF PERJURY UNDER THE LAWS OF THE STATE OF CALIFORNIA THAT THE FOREGOING PARAGRAPH IS TRUE AND CORRECT. WITNESS MY HAND: SIGNATURE: NAME (PRINT): PRINCIPAL COUNTY OF BUSINESS: MY COMMISSION NUMBER: MY COMMISSION EXPIRES: MY COMMISSION EXPIRES:	
OF SATISFACTORY EVIDENCE TO BE THE PERSON(S) WHOSE NAME(S) IS/ARE SUBSCRIBED TO THE WITHIN INSTRUMENT AND ACKNOWLEDGED TO ME THAT HE/SHE/THEY EXECUTED THE SAME IN HIS/HER/THEIR AUTHORIZED CAPACITY(IES), AND THAT BY HIS/HER/THEIR SIGNATURE(S) ON THE INSTRUMENT THE PERSON(S), OR THE ENTITY UPON BEHALF OF WHICH THE PERSON(S) ACTED, EXECUTED THE INSTRUMENT. I CERTIFY UNDER PENALTY OF PERJURY UNDER THE LAWS OF THE STATE OF CALIFORNIA THAT THE FOREGOING PARAGRAPH IS TRUE AND CORRECT. WITNESS MY HAND: SIGNATURE: PRINCIPAL COUNTY OF BUSINESS: MY COMMISSION NUMBER:	
OF SATISFACTORY EVIDENCE TO BE THE PERSON(S) WHOSE NAME(S) IS/ARE SUBSCRIBED TO THE WITHIN INSTRUMENT AND ACKNOWLEDGED TO ME THAT HE/SHE/THEY EXECUTED THE SAME IN HIS/HER/THEIR AUTHORIZED CAPACITY(IES), AND THAT BY HIS/HER/THEIR SIGNATURE(S) ON THE INSTRUMENT THE PERSON(S), OR THE ENTITY UPON BEHALF OF WHICH THE PERSON(S) ACTED, EXECUTED THE INSTRUMENT. I CERTIFY UNDER PENALTY OF PERJURY UNDER THE LAWS OF THE STATE OF CALIFORNIA THAT THE FOREGOING PARAGRAPH IS TRUE AND CORRECT. WITNESS MY HAND: SIGNATURE: NAME (PRINT): PRINCIPAL COUNTY OF BUSINESS:	
OF SATISFACTORY EVIDENCE TO BE THE PERSON(S) WHOSE NAME(S) IS/ARE SUBSCRIBED TO THE WITHIN INSTRUMENT AND ACKNOWLEDGED TO ME THAT HE/SHE/THEY EXECUTED THE SAME IN HIS/HER/THEIR AUTHORIZED CAPACITY(IES), AND THAT BY HIS/HER/THEIR SIGNATURE(S) ON THE INSTRUMENT THE PERSON(S), OR THE ENTITY UPON BEHALF OF WHICH THE PERSON(S) ACTED, EXECUTED THE INSTRUMENT. I CERTIFY UNDER PENALTY OF PERJURY UNDER THE LAWS OF THE STATE OF CALIFORNIA THAT THE FOREGOING PARAGRAPH IS TRUE AND CORRECT. WITNESS MY HAND: SIGNATURE: NAME (PRINT):	
OF SATISFACTORY EVIDENCE TO BE THE PERSON(S) WHOSE NAME(S) IS/ARE SUBSCRIBED TO THE WITHIN INSTRUMENT AND ACKNOWLEDGED TO ME THAT HE/SHE/THEY EXECUTED THE SAME IN HIS/HER/THEIR AUTHORIZED CAPACITY(IES), AND THAT BY HIS/HER/THEIR SIGNATURE(S) ON THE INSTRUMENT THE PERSON(S), OR THE ENTITY UPON BEHALF OF WHICH THE PERSON(S) ACTED, EXECUTED THE INSTRUMENT. I CERTIFY UNDER PENALTY OF PERJURY UNDER THE LAWS OF THE STATE OF CALIFORNIA THAT THE FOREGOING PARAGRAPH IS TRUE AND CORRECT. WITNESS MY HAND: SIGNATURE: NAME (PRINT):	
OF SATISFACTORY EVIDENCE TO BE THE PERSON(S) WHOSE NAME(S) IS/ARE SUBSCRIBED TO THE WITHIN INSTRUMENT AND ACKNOWLEDGED TO ME THAT HE/SHE/THEY EXECUTED THE SAME IN HIS/HER/THEIR AUTHORIZED CAPACITY(IES), AND THAT BY HIS/HER/THEIR SIGNATURE(S) ON THE INSTRUMENT THE PERSON(S), OR THE ENTITY UPON BEHALF OF WHICH THE PERSON(S) ACTED, EXECUTED THE INSTRUMENT. I CERTIFY UNDER PENALTY OF PERJURY UNDER THE LAWS OF THE STATE OF CALIFORNIA THAT THE FOREGOING PARAGRAPH IS TRUE AND CORRECT. WITNESS MY HAND:	
OF SATISFACTORY EVIDENCE TO BE THE PERSON(S) WHOSE NAME(S) IS/ARE SUBSCRIBED TO THE WITHIN INSTRUMENT AND ACKNOWLEDGED TO ME THAT HE/SHE/THEY EXECUTED THE SAME IN HIS/HER/THEIR AUTHORIZED CAPACITY(IES), AND THAT BY HIS/HER/THEIR SIGNATURE(S) ON THE INSTRUMENT THE PERSON(S), OR THE ENTITY UPON BEHALF OF WHICH THE PERSON(S) ACTED, EXECUTED THE INSTRUMENT. I CERTIFY UNDER PENALTY OF PERJURY UNDER THE LAWS OF THE STATE OF CALIFORNIA THAT THE FOREGOING PARAGRAPH IS TRUE AND CORRECT.	
OF SATISFACTORY EVIDENCE TO BE THE PERSON(S) WHOSE NAME(S) IS/ARE SUBSCRIBED TO THE WITHIN INSTRUMENT AND ACKNOWLEDGED TO ME THAT HE/SHE/THEY EXECUTED THE SAME IN HIS/HER/THEIR AUTHORIZED CAPACITY(IES), AND THAT BY HIS/HER/THEIR SIGNATURE(S) ON THE INSTRUMENT THE PERSON(S), OR THE ENTITY UPON BEHALF OF WHICH THE PERSON(S) ACTED, EXECUTED THE INSTRUMENT. I CERTIFY UNDER PENALTY OF PERJURY UNDER THE LAWS OF THE STATE OF CALIFORNIA THAT THE	
OF SATISFACTORY EVIDENCE TO BE THE PERSON(S) WHOSE NAME(S) IS/ARE SUBSCRIBED TO THE WITHIN INSTRUMENT AND ACKNOWLEDGED TO ME THAT HE/SHE/THEY EXECUTED THE SAME IN HIS/HER/THEIR AUTHORIZED CAPACITY(IES), AND THAT BY HIS/HER/THEIR SIGNATURE(S) ON THE INSTRUMENT THE PERSON(S), OR THE ENTITY UPON BEHALF OF WHICH THE PERSON(S) ACTED, EXECUTED THE INSTRUMENT.	
ON BEFORE ME. A NOTARY PUBLIC	
STATE OF CALIFORNIA } COUNTY OF ALAMEDA }	
A NOTARY PUBLIC OR OTHER OFFICER COMPLETING THIS CERTIFICATE VERIFIES ONLY THE IDENTITY OF THE INDIVIDUAL WHO SIGNED THE DOCUMENT TO WHICH THIS CERTIFICATE IS ATTACHED, AND NOT THE TRUTHFULNESS, ACCURACY, OR VALIDITY OF THAT DOCUMENT.	
OPTIONEE'S ACKNOWLEDGMENT	
MY COMMISSION EXPIRES:	
MY COMMISSION NUMBER:	
PRINCIPAL COUNTY OF BUSINESS:	
NAME (PRINT):	
SIGNATURE:	
WITNESS MY HAND:	
I CERTIFY UNDER PENALTY OF PERJURY UNDER THE LAWS OF THE STATE OF CALIFORNIA THAT THE FOREGOING PARAGRAPH IS TRUE AND CORRECT.	
ON, BEFORE ME,, A NOTARY PUBLIC, PERSONALLY APPEARED, WHO PROVED TO ME ON THE BASIS OF SATISFACTORY EVIDENCE TO BE THE PERSON(S) WHOSE NAME(S) IS/ARE SUBSCRIBED TO THE WITHIN INSTRUMENT AND ACKNOWLEDGED TO ME THAT HE/SHE/THEY EXECUTED THE SAME IN HIS/HER/THEIR AUTHORIZED CAPACITY(IES), AND THAT BY HIS/HER/THEIR SIGNATURE(S) ON THE INSTRUMENT THE PERSON(S), OR THE ENTITY UPON BEHALF OF WHICH THE PERSON(S) ACTED, EXECUTED THE INSTRUMENT.	
STATE OF CALIFORNIA } COUNTY OF ALAMEDA }	
A NOTARY PUBLIC OR OTHER OFFICER COMPLETING THIS CERTIFICATE VERIFIES ONLY THE IDENTITY OF THE INDIVIDUAL WHO SIGNED THE DOCUMENT TO WHICH THIS CERTIFICATE IS ATTACHED, AND NOT THE TRUTHFULNESS, ACCURACY, OR VALIDITY OF THAT DOCUMENT.	

SHEET 1 OF 11

COUNTY OF ALAMEDA, STATE OF CALIFORNIA

DEPUTY COUNTY RECORDER

TRACT 8428 SOHAY

CONSISTING OF 11 SHEETS
FOR 110 CONDOMINIUM UNITS
BEING A SUBDIVISION OF PARCEL 4, 6 THROUGH 11 AS
DESCRIBED IN THE GRANT DEED RECORDED UNDER INSTRUMENT NUMBER
2018152492 TOGETHER WITH THAT CERTAIN GRANT DEED RECORDED
UNDER INSTRUMENT NUMBER 2018152493. BOTH OF
OFFICIAL RECORDS OF ALAMEDA COUNTY.
CITY OF HAYWARD, CALIFORNIA

Carlson, Barbee & Gibson, Inc.

CIVIL ENGINEERS • SURVEYORS • PLANNERS
SAN RAMON • WEST SACRAMENTO

NOVEMBER 2018

CITY SURVEYOR'S STATEMENT

I, DAN S. SCOTT III, CITY SURVEYOR HAVING BEEN AUTHORIZED TO PERFORM THE FUNCTIONS OF THE CITY SURVEYOR OF THE CITY OF HAYWARD, COUNTY OF ALAMEDA, STATE OF CALIFORNIA, DO HEREBY CERTIFY THAT I HAVE EXAMINED THE HEREIN EMBODIED FINAL MAP ENTITLED "TRACT 8428, SOHAY", CITY OF HAYWARD, ALAMEDA COUNTY, CALIFORNIA:

I AM SATISFIED THAT THE SURVEY DATA SHOWN THEREIN IS TECHNICALLY CORRECT.

IN WITNESS WHEREOF, I HEREUNTO SET MY HAND THIS _____ DAY OF____



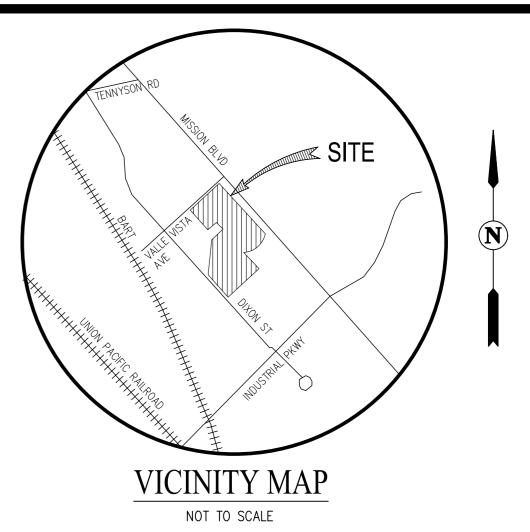
DAN S. SCOTT III, PLS 7840 CITY SURVEYOR, CITY OF HAYWARD ALAMEDA COUNTY, STATE OF CALIFORNIA

SURVEYOR'S STATEMENT

I, MARK H. WEHBER, HEREBY STATE THAT THIS MAP WAS PREPARED BY ME OR UNDER MY DIRECTION AT THE REQUEST OF SOHAY—HAYWARD, L.P., IT IS BASED UPON A FIELD SURVEY PERFORMED BY ME OR UNDER MY DIRECTION ON AUGUST 2017, IN CONFORMANCE WITH THE REQUIREMENTS OF THE SUBDIVISION MAP ACT AND LOCAL ORDINANCE, AND IS TRUE AND COMPLETE AS SHOWN. I HEREBY STATE THAT THIS FINAL MAP SUBSTANTIALLY CONFORMS TO THE CONDITIONALLY APPROVED TENTATIVE MAP (IF ANY) AND APPROVED AMENDMENTS THEREOF, I ALSO HEREBY STATE THAT ALL THE MONUMENTS ARE OF THE CHARACTER AND OCCUPY THE POSITIONS INDICATED OR THAT THEY WILL BE SET IN THOSE POSITIONS BEFORE DECEMBER 31, 2021, AND THAT THE MONUMENTS ARE, OR WILL BE SUFFICIENT TO ENABLE THE SURVEY TO BE RETRACED, AND THAT THIS FINAL MAP SUBSTANTIALLY CONFORMS TO THE CONDITIONALLY APPROVED TENTATIVE MAP. THE GROSS AREA WITHIN THIS MAP IS 12.75 ACRES MORE OR LESS.



MARK H. WEHBER, P.L.S. L.S. NO. 7960



CITY CLERK'S STATEMENT

I, MIRIAM LENS, CITY CLERK AND CLERK OF THE COUNCIL OF THE CITY OF HAYWARD, ALAMEDA COUNTY, STATE OF CALIFORNIA, DO HEREBY CERTIFY THAT THE HEREIN EMBODIED FINAL MAP ENTITLED, "TRACT 8428, SOHAY", CONSISTING OF 11 SHEETS, THIS STATEMENT BEING ON SHEET 2 THEREOF, WAS PRESENTED TO SAID COUNCIL, AS PROVIDED BY LAW, AT A REGULAR MEETING HELD ON THIS _______ DAY OF ________,

20______, AND THAT SAID COUNCIL DID THEREUPON, BY RESOLUTION NUMBER _____, PASSED AND ADOPTED AT SAID MEETING, APPROVED SAID MAP AND ACCEPTED ON BEHALF OF THE PUBLIC PARCEL J, AN EASEMENT FOR STREET PURPOSES BEING THAT PORTION DESIGNATED HEREON AS "VALLE VISTA AVENUE PUBLIC STREET DEDICATION" AND "DIXON STREET PUBLIC STREET DEDICATION"; AND ACCEPTED ON BEHALF OF THE PUBLIC THE EASEMENTS OFFERED FOR DEDICATION AS "PUE" (PUBLIC UTILITY EASEMENT), "WLE" (WATER LINE EASEMENT), "SSE" (SANITARY SEWER EASEMENT), "EVAE" (EMERGENCY VEHICLE ACCESS EASEMENT).

	l	WITNESS	WHEREOF,	I HEREUNTO	SET	MY	HAND	THIS	DAY OF_	, 20	
--	---	---------	----------	------------	-----	----	------	------	---------	------	--

MIRIAM LENS, CITY CLERK AND
CLERK OF THE COUNCIL OF THE CITY OF HAYWARD,
ALAMEDA COUNTY, STATE OF CALIFORNIA

CITY ENGINEER'S STATEMENT

I, ALEX AMERI, INTERIM CITY ENGINEER OF THE CITY OF HAYWARD, DO HEREBY STATE THAT THE HEREIN EMBODIED FINAL MAP, ENTITLED "TRACT 8428 SOHAY", CITY OF HAYWARD, ALAMEDA COUNTY, CALIFORNIA, CONSISTING OF 11 SHEETS, THIS STATEMENT BEING ON SHEET 2 THEREOF; HAS BEEN EXAMINED AND THAT THE SUBDIVISION, AS SHOWN UPON SAID MAP, IS SUBSTANTIALLY THE SAME AS SAID SUBDIVISION APPEARED ON THE APPROVED OR CONDITIONALLY APPROVED TENTATIVE MAP AND ANY APPROVED AMENDMENTS THEREOF; AND THAT ALL PROVISIONS OF THE SUBDIVISION MAP ACT OF THE STATE OF CALIFORNIA AND AMENDMENTS THERETO, AND ANY LOCAL ORDINANCES APPLICABLE AT THE TIME OF APPROVAL OF THE TENTATIVE MAP HAVE BEEN COMPLIED WITH.

IN WITNESS WHEREOF, I HEREUNTO SET MY HAND THIS _____ DAY OF_____, 20____.



ALEX AMERI RCE NO. 40155 INTERIM CITY ENGINEER, CITY OF HAYWARD ALAMEDA COUNTY, STATE OF CALIFORNIA

SOIL / GEOTECHNICAL REPORT NOTE

A SOILS REPORT ON THIS PROPERTY HAS BEEN PREPARED BY ENGEO, INC. ENTITLED "GEOLOGICAL FEASIBILITY REPORT— VALLE VISTA (VARIOUS PARCELS)", PROJECT NO. 12923.000.000 DATED APRIL 27, 2016, WHICH HAS BEEN FILED WITH THE CITY OF HAYWARD.

CLERK OF THE BOARD OF SUPERVISORS STATEMENT

STATE OF CALIFORNIA, DO HEREBY CERTIFY, AS CHECKED BELOW THAT:
[] AN APPROVED BOND HAS BEEN FILED WITH THE SUPERVISORS OF THE SAID COUNTY AND STATE IN THE AMOUNT OF \$ CONDITIONED FOR PAYMENT OF ALL TAXES AND SPECIAL ASSESSMENTS COLLECTED AS TAXES, WHICH ARE NOT A LIEN AGAINST SAID LAND OR ANY PART THEREOF BUT NOT YET PAYABLE AND WAS DULY APPROVED BY SAID BOARD IN SAID AMOUNT.
[] ALL TAXES AND SPECIAL ASSESSMENTS COLLECTED AS TAXES HAVE BEEN PAID AS CERTIFIED BY THE TREASURER—TAX COLLECTOR OF THE COUNTY OF ALAMEDA.

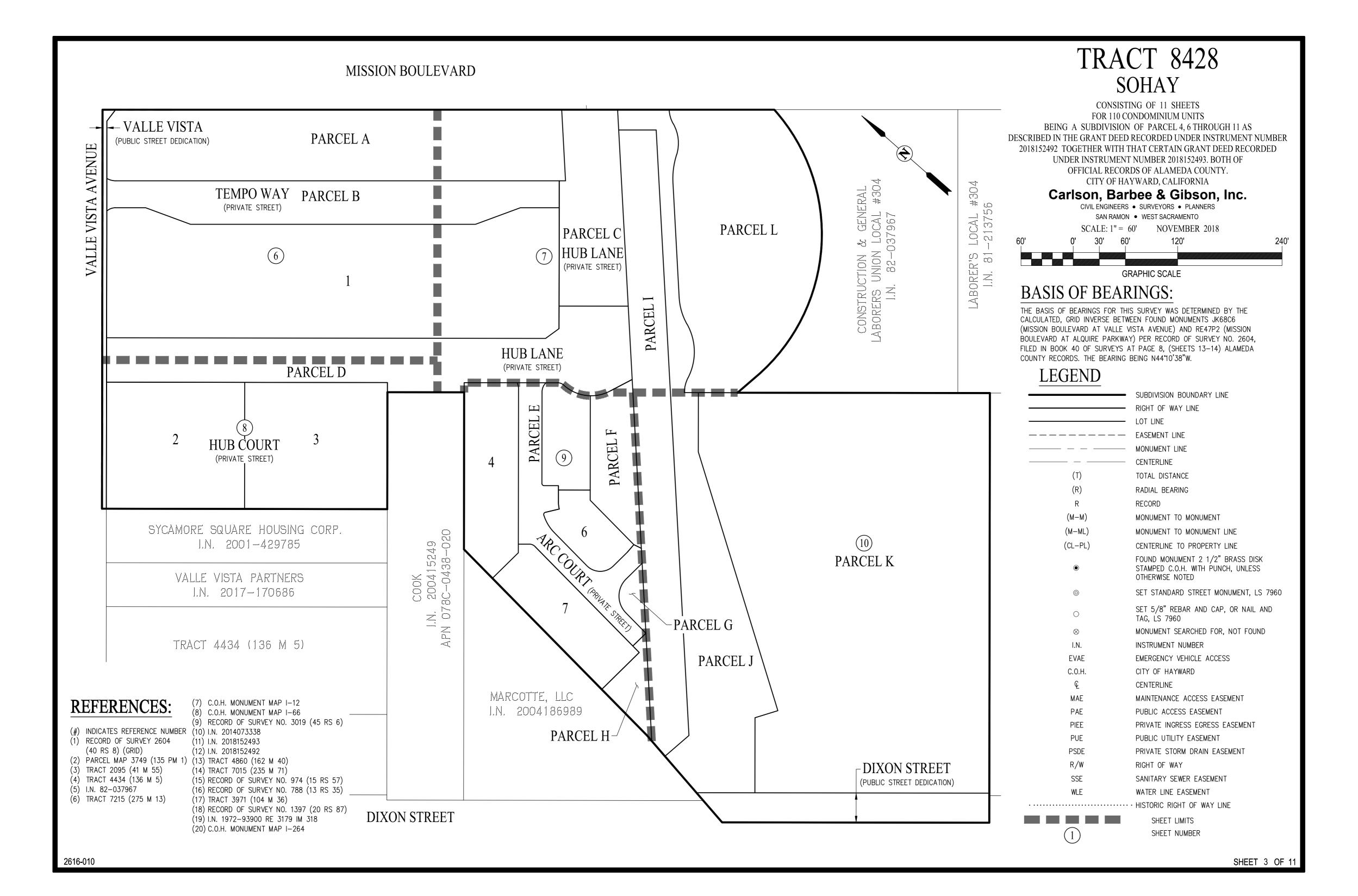
IN WITNESS WHEREOF, I HEREUNTO SET MY HAND THIS _____ DAY OF_____, 20___.

I, ANIKA CAMPBELL-BELTON, CLERK OF THE BOARD OF SUPERVISORS OF THE COUNTY OF ALAMEDA,

ANIKA CAMPBELL-BELTON	
CLERK OF THE BOARD OF SUPERVISORS	
COUNTY OF ALAMEDA, CALIFORNIA	

BY: _	
	DEPUTY CLERK

2616-010 SHEET 2 OF 11



3.5" BRASS DISC IN ROCK OUTCROPPING USC&GS "GROVE" "1947" "1965" HT2576 N 2064782.90 E 6126497.45 ALQUIRE PARK W_{AY} THESE LINES ARE GRAPHIC ONLY, NOT DIRECTIONALLY ACCURATE OVERHILL DRIVE BASIS OF BEARINGS N44°10'38"W 1831.76' MISSION BOULEVARD N46°38'42"W 23158.04' GPS TIE TO USC&GS S1197 `FOUND STANDARD CITY MONUMENT FOUND STANDARD CITY MONUMENT COUNTY MON. ID RE47P2 PER 40 RS 8 N 2055457.64 E 6113766.26 COUNTY MON. ID JK68C6 PER 40 RS 8 N 2056771.36 E 6112489.74 3.5" BRASS DISC IN TOP OF CURB USC&GS "S1197" "1969" INDUSTRIAL PARKWAY N 2072669.73 E 6095651.19 OPPERFIELD AVENUE **TRACT 8428** VALLE VISTA DIXON STREET

TRACT 8428 SOHAY

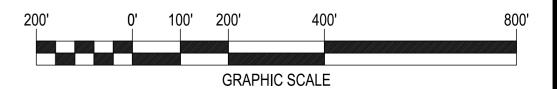
CONSISTING OF 11 SHEETS
FOR 110 CONDOMINIUM UNITS
BEING A SUBDIVISION OF PARCEL 4, 6 THROUGH 11 AS
DESCRIBED IN THE GRANT DEED RECORDED UNDER INSTRUMENT NUMBER
2018152492 TOGETHER WITH THAT CERTAIN GRANT DEED RECORDED
UNDER INSTRUMENT NUMBER 2018152493. BOTH OF

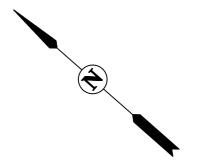
OFFICIAL RECORDS OF ALAMEDA COUNTY. CITY OF HAYWARD, CALIFORNIA

Carlson, Barbee & Gibson, Inc. CIVIL ENGINEERS • SURVEYORS • PLANNERS

SAN RAMON • WEST SACRAMENTO

SCALE: 1" = 200' NOVEMBER 2018





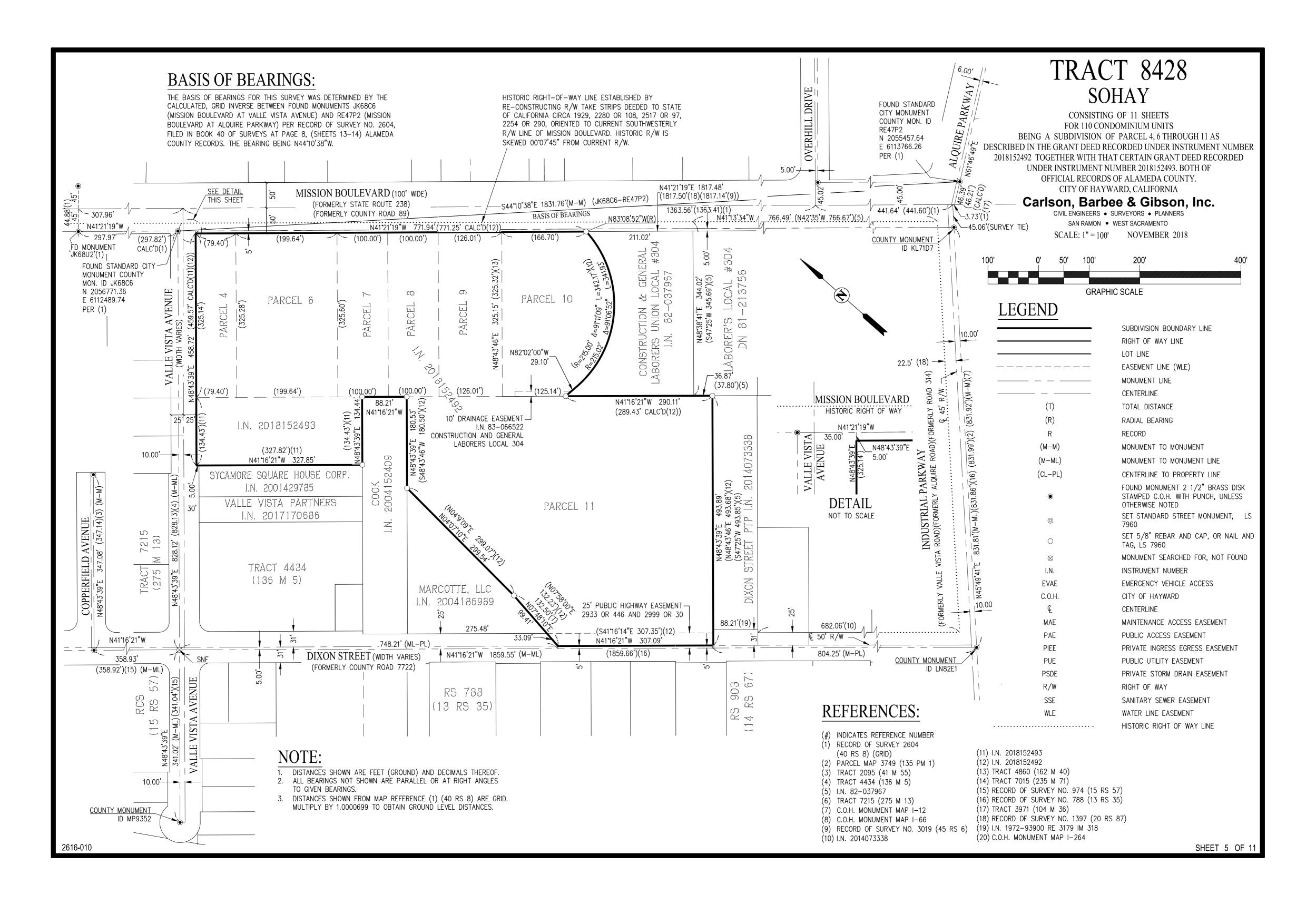
BASIS OF BEARINGS:

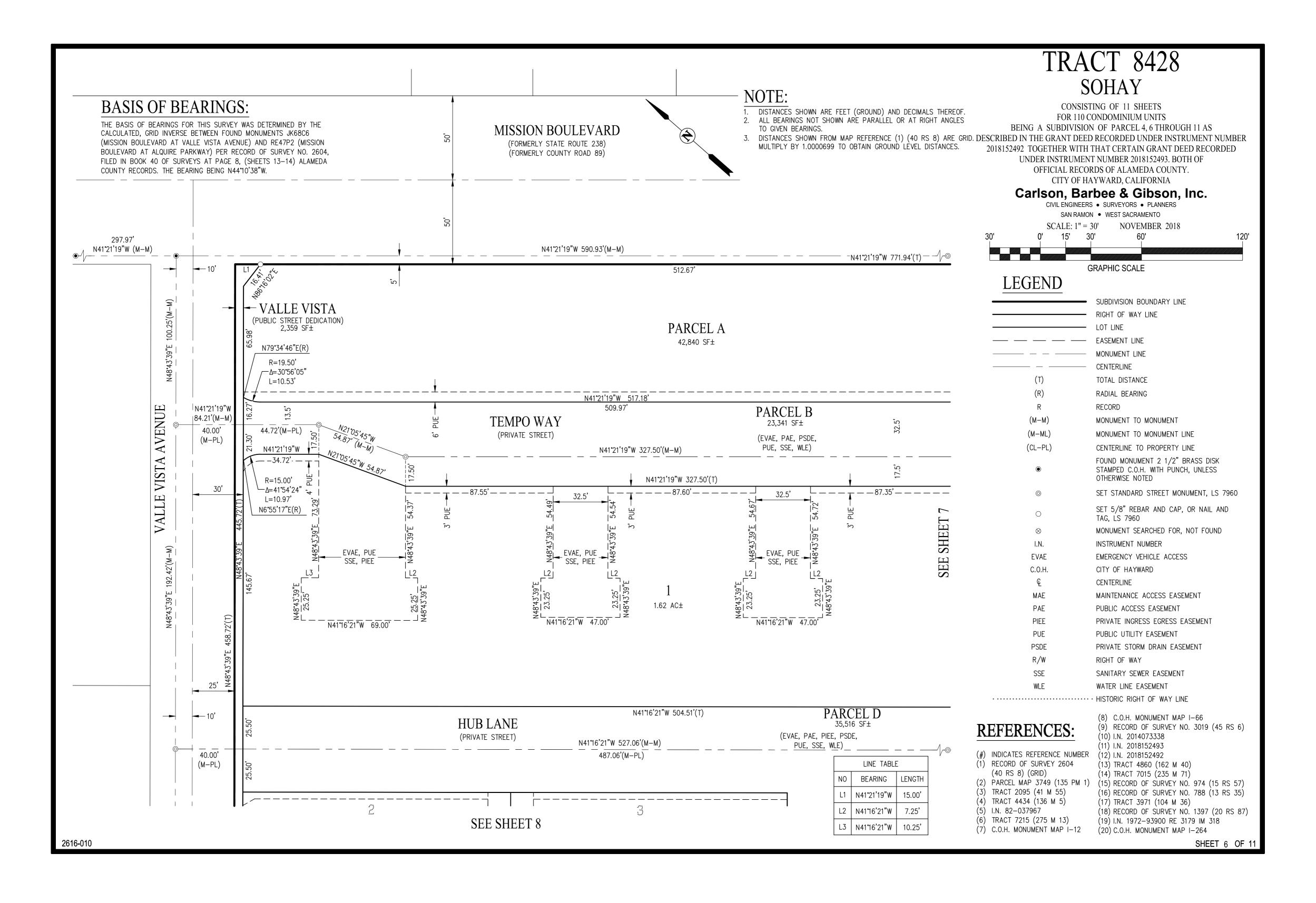
THE BASIS OF BEARINGS FOR THIS SURVEY WAS DETERMINED BY THE CALCULATED, GRID INVERSE BETWEEN FOUND MONUMENTS JK68C6 (MISSION BOULEVARD AT VALLE VISTA AVENUE) AND RE47P2 (MISSION BOULEVARD AT ALQUIRE PARKWAY) PER RECORD OF SURVEY NO. 2604, FILED IN BOOK 40 OF SURVEYS AT PAGE 8, (SHEETS 13–14) ALAMEDA COUNTY RECORDS. THE BEARING BEING N44°10'38"W.

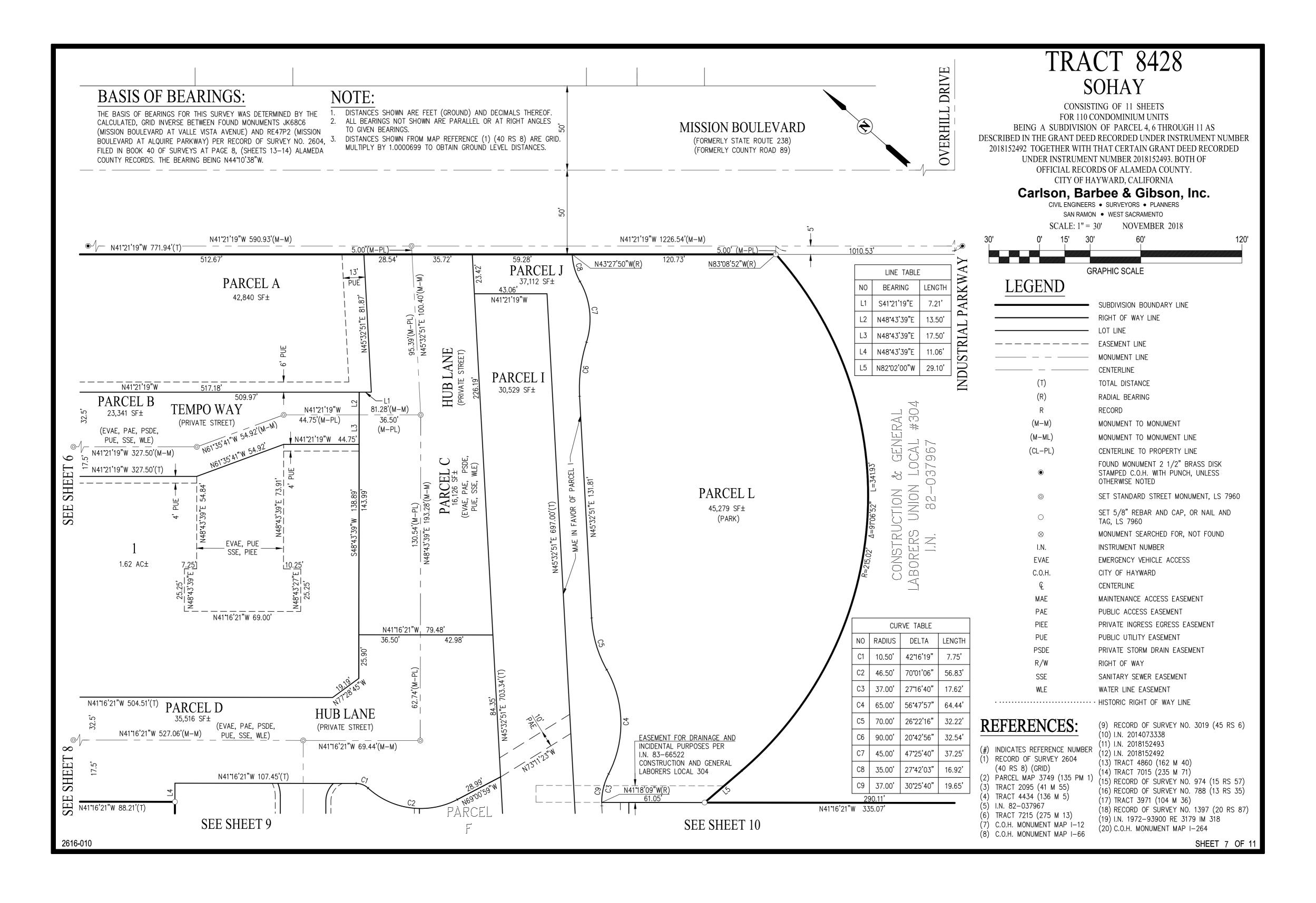
NOTE: COORDINATES SHOWN HERE ARE BASED ON THE NORTH AMERICAN DATUM OF 1983 (NAD83), EPOCH 1991.35, WITH VALUES DERIVED FROM THE GLOBAL POSITIONING SYSTEM (GPS) SURVEY DESCRIBED IN RECORD OF SURVEY NO. 2604 (40 RS 8). DISTANCES SHOWN ON THIS SHEET ARE GRID. TO OBTAIN GROUND LEVEL DISTANCES, MULTIPLY BY 1.0000699.

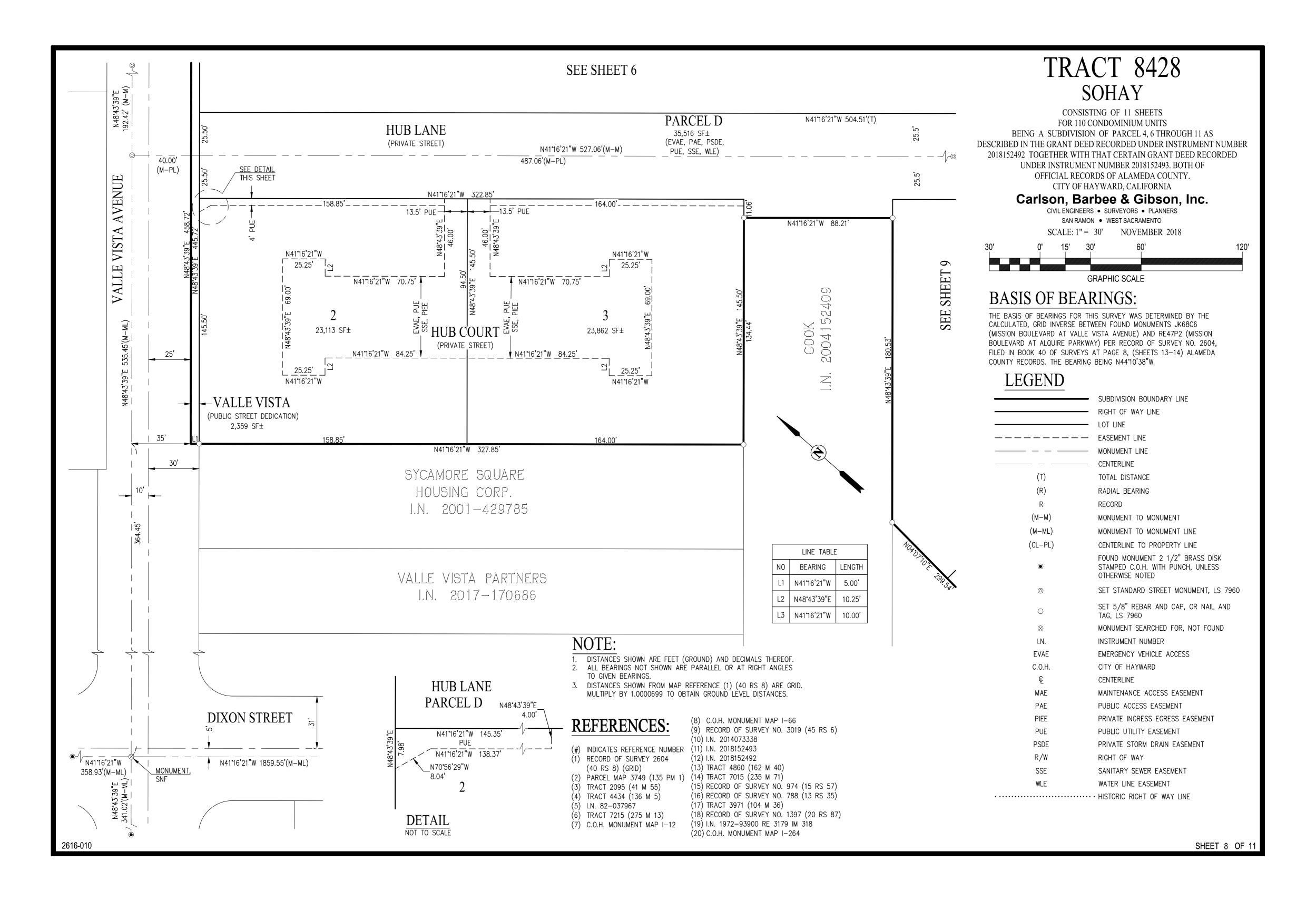
GPS CONTROL TIES

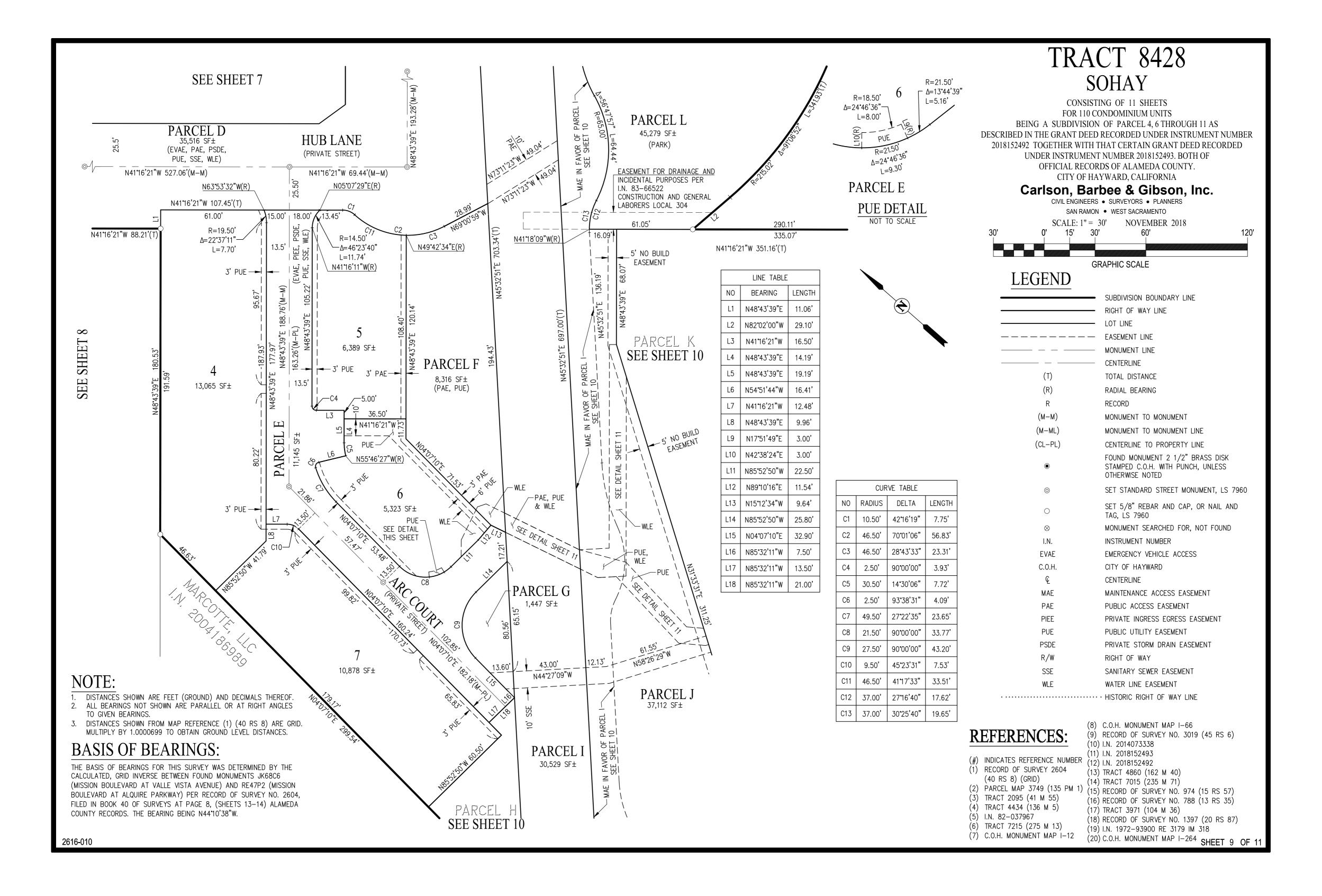
2616-010 SHEET 4 OF 11

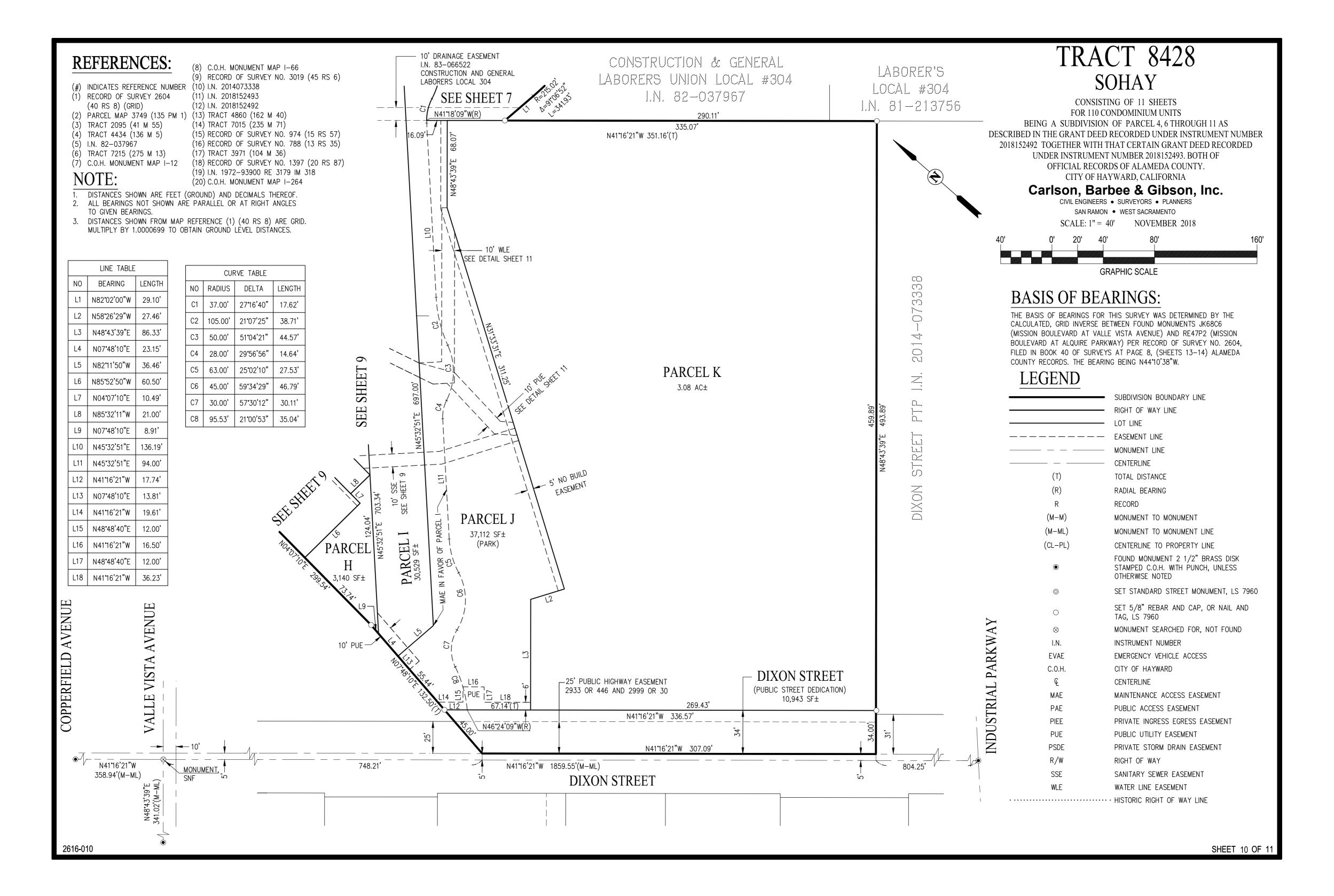


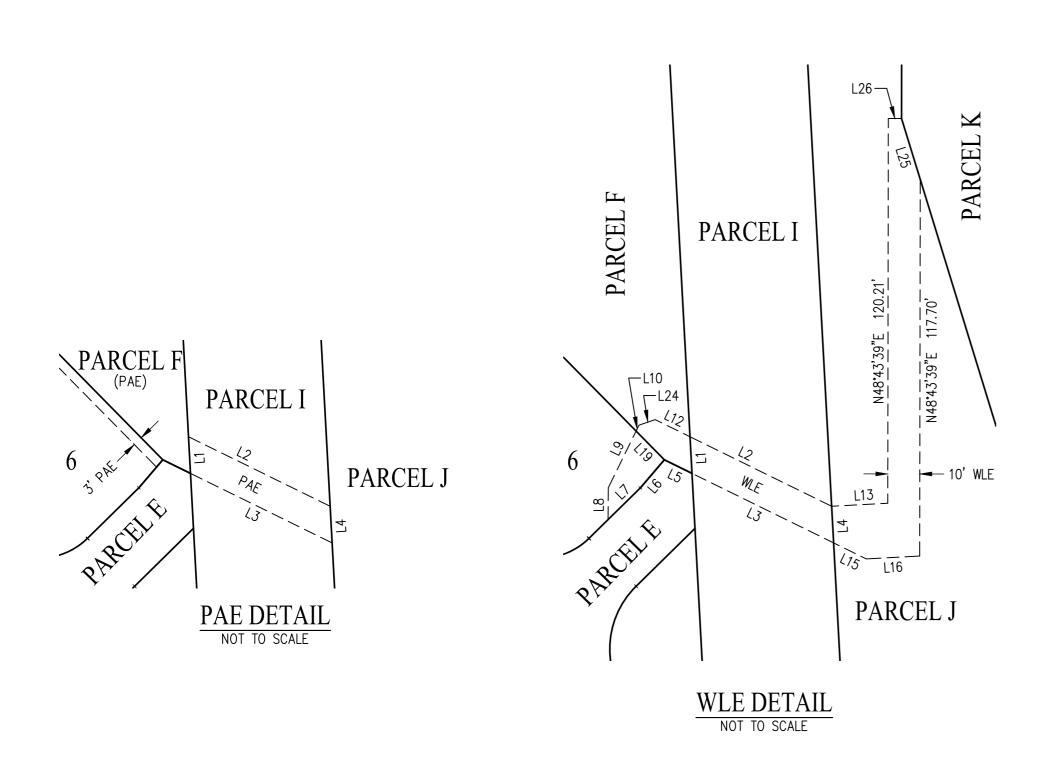


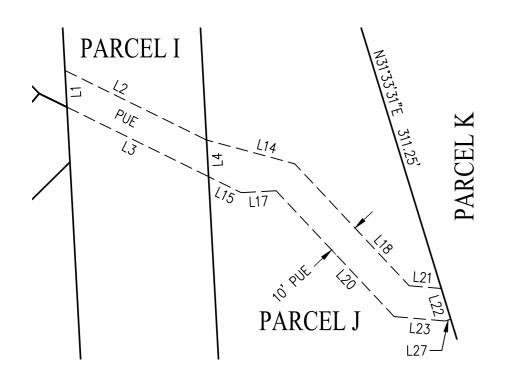












PUE DETAIL NOT TO SCALE

LINE TABLE BEARING LENGTH N45°32'51"E 11.46' L2 N15°12'34"W 49.28' L3 N15°12'34"W 49.28' N45°32'51"E 11.46' N15°12'34"W 9.64 N89°10'16"E 11.54 L7 N85°51'56"W 14.14 L8 N49°07'10"E 9.99' L9 N74°47'26"E 19.69' L10 N74°47'26"E 2.05 N85°52'50"W 22.50 L12 N15°12'34"W 12.13 L13 N44°27'09"W 17.55 L14 N26°15'31"W 28.50' L15 N15°12'34"W 11.36 L16 N44°27'09"W 16.71 L17 N44°27'09"W 10.17 L18 N05°28'08"E 51.91' L19 N04°07'10"E 12.59 L20 N05°28'08"E 53.89 | L21 | N36°27'08"W | 10.20' N31°33'31"E 10.00' L23 N36°27'08"W 15.98' | L24 | N60°12'34"W | 5.35 L25 N31°33'31"E 19.89' L26 N41°16'21"W L27 N58°26'29"W 1.85'


TRACT 8428 **SOHAY**

CONSISTING OF 11 SHEETS FOR 110 CONDOMINIUM UNITS BEING A SUBDIVISION OF PARCEL 4, 6 THROUGH 11 AS DESCRIBED IN THE GRANT DEED RECORDED UNDER INSTRUMENT NUMBER

2018152492 TOGETHER WITH THAT CERTAIN GRANT DEED RECORDED UNDER INSTRUMENT NUMBER 2018152493. BOTH OF OFFICIAL RECORDS OF ALAMEDA COUNTY. CITY OF HAYWARD, CALIFORNIA

Carlson, Barbee & Gibson, Inc.

CIVIL ENGINEERS • SURVEYORS • PLANNERS SAN RAMON • WEST SACRAMENTO



NOTE:

- DISTANCES SHOWN ARE FEET (GROUND) AND DECIMALS THEREOF.
 ALL BEARINGS NOT SHOWN ARE PARALLEL OR AT RIGHT ANGLES
- TO GIVEN BEARINGS.
- DISTANCES SHOWN FROM MAP REFERENCE (1) (40 RS 8) ARE GRID. MULTIPLY BY 1.0000699 TO OBTAIN GROUND LEVEL DISTANCES.
- 4. SEE SHEET 5 FOR REFERENCES, BASIS OF BEARINGS AND LEGEND.

2616-010 SHEET 11 OF 11

OWNER'S STATEMENT

THE UNDERSIGNED, SOHAY—HAYWARD, L.P., DOES HEREBY STATE THAT THEY ARE THE OWNERS OF THE LAND DELINEATED AND EMBRACED WITHIN THE EXTERIOR BOUNDARY LINES OF THE HEREIN EMBODIED MAP ENTITLED "TRACT 8444 SOHAY", CITY OF HAYWARD, COUNTY OF ALAMEDA, CALIFORNIA" CONSISTING OF 6 SHEETS, THIS STATEMENT BEING ON SHEET ONE (1) THEREOF; THAT SAID UNDERSIGNED ACQUIRED TITLE TO SAID LAND BY VIRTUE OF THAT GRANT DEED RECORDED AUGUST 3, 2018, AS INSTRUMENT NUMBER 2018152492, OFFICIAL RECORDS OF ALAMEDA COUNTY, CALIFORNIA, AND THAT SAID UNDERSIGNED HAS CAUSED SAID MAP TO BE PREPARED FOR RECORD; AND THAT SAID UNDERSIGNED CONSENTS TO THE PREPARATION AND FILING OF THIS MAP;

AND THE UNDERSIGNED DO HEREBY DEDICATE TO THE PUBLIC FOREVER, EASEMENTS WITH THE RIGHT OF INGRESS AND EGRESS FOR THE PURPOSE OF CONSTRUCTION AND MAINTENANCE OF APPLICABLE STRUCTURES AND APPURTENANCES UNDER, UPON AND OVER ANY AREA OR STRIP OF LAND DESIGNATED AS "PUE" (PUBLIC UTILITY EASEMENT), AS DELINEATED WITHIN THE EXTERIOR BOUNDARY OF THIS MAP; AND THAT SAID AREAS OR STRIPS OF LAND ARE TO BE KEPT OPEN AND FREE FROM BUILDINGS OR STRUCTURES OF ANY KIND, EXCEPT APPLICABLE UTILITY STRUCTURES, DRAINAGE FACILITIES, SEWER FACILITIES, WATER FACILITIES, IRRIGATION SYSTEMS, APPURTENANCES, AND LAWFUL FENCES;

AND THE UNDERSIGNED DO HEREBY DEDICATE EASEMENTS TO THE CITY OF HAYWARD FOR PUBLIC USE, THE AREAS DESIGNATED AS "WLE" (WATER LINE EASEMENT) FOR INGRESS AND EGRESS, CONSTRUCTION AND MAINTENANCE OF WATER SYSTEM FACILITIES INCLUDING WATER LINES AND APPURTENANCES THERETO; MAINTENANCE OF SAID WATER SYSTEM FACILITIES, WATER LINES AND APPURTENANCES THERETO SHALL BE THE RESPONSIBILITY OF THE CITY OF HAYWARD;

AND THE UNDERSIGNED DO HEREBY DEDICATE EASEMENTS TO THE CITY OF HAYWARD FOR PUBLIC USE, THE AREAS DESIGNATED AS "SSE" (SANITARY SEWER EASEMENT) FOR SANITARY SEWER PURPOSES, INCLUDING INGRESS AND EGRESS, CONSTRUCTION AND MAINTENANCE OF IMPROVEMENTS, STRUCTURES, AND APPURTENANCES, WHETHER COVERED OR OPEN AND FOR THE CLEARING OF OBSTRUCTIONS AND VEGETATION; MAINTENANCE OF SAID SEWER IMPROVEMENTS, STRUCTURES AND APPURTENANCES THERETO SHALL BE THE RESPONSIBILITY OF THE CITY OF HAYWARD;

AND THE UNDERSIGNED DO HEREBY DEDICATE EASEMENTS TO THE PUBLIC SOLELY FOR EMERGENCY VEHICLE ACCESS OVER, UPON AND ACROSS THOSE AREAS DESIGNATED AS "EVAE" (EMERGENCY VEHICLE ACCESS EASEMENT);

AND THE UNDERSIGNED DO HEREBY RESERVE THE PARCEL LABELED PARCEL E IS FOR ACCESS, OPEN SPACE, UTILITY, DRAINAGE, WALL/FENCE MAINTENANCE, STORM WATER TREATMENT, AND LANDSCAPING PURPOSES. SAID PARCELS SHALL BE OWNED AND MAINTAINED IN ACCORDANCE WITH COVENANTS, CONDITIONS AND RESTRICTIONS GOVERNING TRACT 8444;

AND THE UNDERSIGNED DO HEREBY RESERVE THE PARCELS LABELED PARCEL A, PARCEL B, PARCEL C AND PARCEL D, FOR THE PURPOSES OF PRIVATE STREETS, PARKING AND DRIVEWAYS; SAID PARCELS HEREBY CONSTITUTES PRIVATE INGRESS/EGRESS EASEMENT (PIEE) AND PRIVATE STORM DRAINAGE EASEMENTS (PSDE) FOR THE BENEFIT OF ALL THE LOTS AND PARCELS WITHIN THIS MAP; MAINTENANCE OF SAID PARCEL SHALL BE THE RESPONSIBILITY OF SAID HOMEOWNER'S ASSOCIATION IN ACCORDANCE WITH THE RESTRICTIONS GOVERNING THIS SUBDIVISION; SAID PARCELS ARE NOT OFFERED FOR DEDICATION TO THE PUBLIC.

THIS MAP SHOWS ALL EASEMENTS ON THE PREMISES, OR OF THE RECORD, UNLESS OTHERWISE NOTED.

IN WITNESS WHEREOF, THE UNDERSIGNED HAS CAUSED THIS STATEMENT AND THESE DEDICATIONS TO BE EXECUTED THIS ______ DAY OF ______, 20_____.

SOAHY-HAYWARD, L.P., A DELAWARE LIMITED PARTNERSHIP

BY:	
PRINT NAME:	
TITLE:	

TRACT 8444 SOHAY

CONSISTING OF 6 SHEETS
FOR 88 CONDOMINIUM UNITS
BEING A SUBDIVISION OF PARCEL K OF TRACT 8428 SOHAY,
FILED IN BOOK ___ OF MAPS, AT PAGE ___
OFFICIAL RECORDS OF ALAMEDA COUNTY.
CITY OF HAYWARD, CALIFORNIA

Carlson, Barbee & Gibson, Inc.

CIVIL ENGINEERS • SURVEYORS • PLANNERS
SAN RAMON • WEST SACRAMENTO

OCTOBER 2018

OWNER'S ACKNOWLEDGMENT

A NOTARY PUBLIC OR OTHER OFFICER COMPLETING THIS CERTIFICATE VERIFIES ONLY THE IDENTITY OF THE INDIVIDUAL WHO SIGNED THE DOCUMENT TO WHICH THIS CERTIFICATE IS ATTACHED, AND NOT THE TRUTHFULNESS, ACCURACY, OR VALIDITY OF THAT DOCUMENT.

STATE OF CALIFORNIA }
COUNTY OF ALAMEDA }

ON ________, BEFORE ME, ________, A NOTARY PUBLIC, PERSONALLY APPEARED ________, WHO PROVED TO ME ON THE BASIS OF SATISFACTORY EVIDENCE TO BE THE PERSON(S) WHOSE NAME(S) IS/ARE SUBSCRIBED TO THE WITHIN INSTRUMENT AND ACKNOWLEDGED TO ME THAT HE/SHE/THEY EXECUTED THE SAME IN HIS/HER/THEIR AUTHORIZED CAPACITY(IES), AND THAT BY HIS/HER/THEIR SIGNATURE(S) ON THE INSTRUMENT THE PERSON(S), OR THE ENTITY UPON BEHALF OF WHICH THE PERSON(S) ACTED, EXECUTED THE INSTRUMENT.

I CERTIFY UNDER PENALTY OF PERJURY UNDER THE LAWS OF THE STATE OF CALIFORNIA THAT THE FOREGOING PARAGRAPH IS TRUE AND CORRECT.

WITNESS MY HAND:

NAME (PRINT):

PRINCIPAL COUNTY OF BUSINESS:

MY COMMISSION NUMBER: _____

MY COMMISSION EXPIRES:

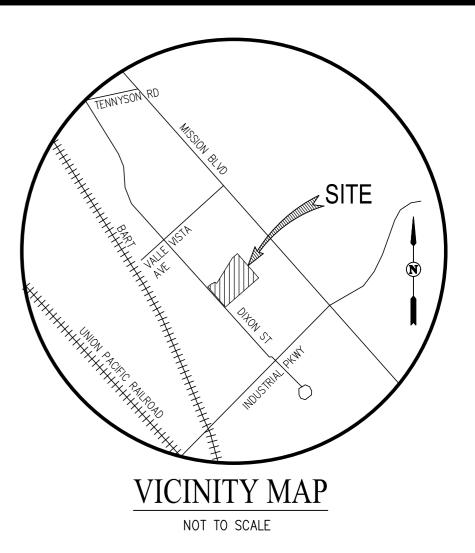
SURVEYOR'S STATEMENT

I, MARK H. WEHBER, HEREBY STATE THAT THIS MAP WAS PREPARED BY ME OR UNDER MY DIRECTION AT THE REQUEST OF SOHAY—HAYWARD, L.P., IT IS BASED UPON A FIELD SURVEY PERFORMED BY ME OR UNDER MY DIRECTION ON AUGUST 2017, IN CONFORMANCE WITH THE REQUIREMENTS OF THE SUBDIVISION MAP ACT AND LOCAL ORDINANCE, AND IS TRUE AND COMPLETE AS SHOWN. I HEREBY STATE THAT THIS FINAL MAP SUBSTANTIALLY CONFORMS TO THE CONDITIONALLY APPROVED TENTATIVE MAP (IF ANY) AND APPROVED AMENDMENTS THEREOF, I ALSO HEREBY STATE THAT ALL THE MONUMENTS ARE OF THE CHARACTER AND OCCUPY THE POSITIONS INDICATED OR THAT THEY WILL BE SET IN THOSE POSITIONS BEFORE DECEMBER 31, 2021, AND THAT THE MONUMENTS ARE, OR WILL BE SUFFICIENT TO ENABLE THE SURVEY TO BE RETRACED, AND THAT THIS FINAL MAP SUBSTANTIALLY CONFORMS TO THE CONDITIONALLY APPROVED TENTATIVE MAP. THE GROSS AREA WITHIN THIS MAP IS 3.09 ACRES MORE OR LESS.

DATE



MARK H. WEHBER, P.L.S. L.S. NO. 7960




CITY SURVEYOR'S STATEMENT

I, DAN S. SCOTT III, CITY SURVEYOR HAVING BEEN AUTHORIZED TO PERFORM THE FUNCTIONS OF THE CITY SURVEYOR OF THE CITY OF HAYWARD, COUNTY OF ALAMEDA, STATE OF CALIFORNIA, DO HEREBY CERTIFY THAT I HAVE EXAMINED THE HEREIN EMBODIED FINAL MAP ENTITLED "TRACT 8444, SOHAY", CITY OF HAYWARD, ALAMEDA COUNTY, CALIFORNIA:

I AM SATISFIED THAT THE SURVEY DATA SHOWN THEREIN IS TECHNICALLY CORRECT.

IN WITNESS WHEREOF, I HEREUNTO SET MY HAND THIS _____ DAY OF_____, 20____



DAN S. SCOTT III, PLS 7840 CITY SURVEYOR, CITY OF HAYWARD ALAMEDA COUNTY, STATE OF CALIFORNIA

COUNTY RECORDER'S STATEMENT

FILED FOR RECORD, THIS	_ DAY OF	, 20,	AT	IN BOOK
OF MAPS, AT PAGE	, AT THE REQUES	T OF FIRST AMERICAN	TITLE COMPANY	

STEVE MANNING
COUNTY RECORDER IN AND FOR THE
COUNTY OF ALAMEDA, STATE OF CALIFORNIA

BY:

DEPUTY COUNTY RECORDER

2616-010 SHEET 1 OF 6

TRACT 8444 SOHAY

CONSISTING OF 6 SHEETS
FOR 88 CONDOMINIUM UNITS
BEING A SUBDIVISION OF PARCEL K OF TRACT 8428 SOHAY,
FILED IN BOOK ___ OF MAPS, AT PAGE ___
OFFICIAL RECORDS OF ALAMEDA COUNTY.
CITY OF HAYWARD, CALIFORNIA

Carlson, Barbee & Gibson, Inc.

CIVIL ENGINEERS • SURVEYORS • PLANNERS
SAN RAMON • WEST SACRAMENTO

OCTOBER 2018

CITY ENGINEER'S STATEMENT

I, ALEX AMERI, INTERIM CITY ENGINEER OF THE CITY OF HAYWARD, DO HEREBY STATE THAT THE HEREIN EMBODIED FINAL MAP, ENTITLED "TRACT 8444, SOHAY", CITY OF HAYWARD, ALAMEDA COUNTY, CALIFORNIA, CONSISTING OF 6 SHEETS, THIS STATEMENT BEING ON SHEET 2 THEREOF; HAS BEEN EXAMINED AND THAT THE SUBDIVISION, AS SHOWN UPON SAID MAP, IS SUBSTANTIALLY THE SAME AS SAID SUBDIVISION APPEARED ON THE APPROVED OR CONDITIONALLY APPROVED TENTATIVE MAP AND ANY APPROVED AMENDMENTS THEREOF; AND THAT ALL PROVISIONS OF THE SUBDIVISION MAP ACT OF THE STATE OF CALIFORNIA AND AMENDMENTS THERETO, AND ANY LOCAL ORDINANCES APPLICABLE AT THE TIME OF APPROVAL OF THE TENTATIVE MAP HAVE BEEN COMPLIED WITH.

IN WITNESS WHEREOF, I HEREUNTO SET MY HAND THIS _____ DAY OF_____, 20____.



ALEX AMERI RCE NO. 40155
INTERIM CITY ENGINEER, CITY OF HAYWARD
ALAMEDA COUNTY, STATE OF CALIFORNIA

CLERK OF THE BOARD OF SUPERVISORS STATEMENT

I, ANIKA CAMPBELL-BELTON, CLERK OF THE BOARD OF SUPERVISORS OF THE COUNTY OF ALAMEDA, STATE OF CALIFORNIA, DO HEREBY CERTIFY, AS CHECKED BELOW THAT:

[] AN APPROVED BOND HAS BEEN FILED WITH THE SUPERVISORS OF THE SAID COUNTY AND STATE IN THE AMOUNT OF \$______ CONDITIONED FOR PAYMENT OF ALL TAXES AND SPECIAL ASSESSMENTS COLLECTED AS TAXES, WHICH ARE NOT A LIEN AGAINST SAID LAND OR ANY PART THEREOF BUT NOT YET PAYABLE AND WAS DULY APPROVED BY SAID BOARD IN SAID AMOUNT.

IN WITNESS WHEREOF, I HEREUNTO SET MY HAND THIS _____ DAY OF_____, 20___.

ANIKA CAMPBELL-BELTON
CLERK OF THE BOARD OF SUPERVISORS
COUNTY OF ALAMEDA, CALIFORNIA

CITY CLERK'S STATEMENT

I, MIRIAM LENS, CITY CLERK AND CLERK OF THE COUNCIL OF THE CITY OF HAYWARD, ALAMEDA COUNTY, STATE OF CALIFORNIA, DO HEREBY CERTIFY THAT THE HEREIN EMBODIED FINAL MAP ENTITLED, "TRACT 8444, SOHAY", CONSISTING OF 6 SHEETS, THIS STATEMENT BEING ON SHEET 2 THEREOF, WAS PRESENTED TO SAID COUNCIL, AS PROVIDED BY LAW, AT A REGULAR MEETING HELD ON THIS ______ DAY OF _____, 20______, AND THAT SAID COUNCIL DID THEREUPON, BY RESOLUTION NUMBER _____, PASSED AND ADOPTED AT SAID MEETING, APPROVED SAID MAP AND ACCEPTED ON BEHALF OF THE PUBLIC THE EASEMENTS OFFERED FOR DEDICATION AS "PUE" (PUBLIC UTILITY EASEMENT), "WLE" (WATER LINE EASEMENT), "SSE" (SANITARY SEWER EASEMENT), AND "EVAE" (EMERGENCY VEHICLE ACCESS EASEMENT).

IN WITNESS WHEREOF, I HEREUNTO SET MY HAND THIS _____ DAY OF_____, 20____.

MIRIAM LENS, CITY CLERK AND CLERK OF THE COUNCIL OF THE CITY OF HAYWARD, ALAMEDA COUNTY, STATE OF CALIFORNIA

SOIL / GEOTECHNICAL REPORT NOTE

A SOILS REPORT ON THIS PROPERTY HAS BEEN PREPARED BY ENGEO, INC. ENTITLED "GEOLOGICAL FEASIBILITY REPORT— VALLE VISTA (VARIOUS PARCELS)", PROJECT NO. 12923.000.000 DATED APRIL 27, 2016, WHICH HAS BEEN FILED WITH THE CITY OF HAYWARD.

2616-010 SHEET 2 OF 6

