## **OWNER'S STATEMENT**

THE UNDERSIGNED, WILLIAM LYON HOMES, INC., DOES HEREBY STATE THAT THEY ARE THE OWNERS OF THE LAND DELINEATED AND EMBRACED WITHIN THE EXTERIOR BOUNDARY LINES OF THE HEREIN EMBODIED MAP ENTITLED "TRACT 8445 SOHAY", CITY OF HAYWARD, COUNTY OF ALAMEDA, CALIFORNIA" CONSISTING OF 6 SHEETS, THIS STATEMENT BEING ON SHEET ONE (1) THEREOF; THAT SAID OWNERS ACQUIRED TITLE TO SAID LAND BY VIRTUE OF THAT GRANT DEED RECORDED AUGUST 3, 2018, AS INSTRUMENT NUMBER 2018-152492, OFFICIAL RECORDS OF ALAMEDA COUNTY, CALIFORNIA, AND THAT SAID OWNERS HAVE CAUSED SAID MAP TO BE PREPARED FOR RECORD; AND THAT SAID OWNERS CONSENT TO THE PREPARATION AND FILING OF THIS MAP:

AND THE UNDERSIGNED DO HEREBY DEDICATE TO THE PUBLIC FOREVER, EASEMENTS WITH THE RIGHT OF INGRESS AND EGRESS FOR THE PURPOSE OF CONSTRUCTION AND MAINTENANCE OF APPLICABLE STRUCTURES AND APPURTENANCES UNDER, UPON AND OVER ANY AREA OR STRIP OF LAND DESIGNATED AS "PUE" (PUBLIC UTILITY EASEMENT). AS DELINEATED WITHIN THE EXTERIOR BOUNDARY OF THIS MAP: AND THAT SAID AREAS OR STRIPS OF LAND ARE TO BE KEPT OPEN AND FREE FROM BUILDINGS OR STRUCTURES OF ANY KIND, EXCEPT APPLICABLE UTILITY STRUCTURES, DRAINAGE FACILITIES, SEWER FACILITIES, WATER FACILITIES, IRRIGATION SYSTEMS, APPURTENANCES, AND LAWFUL FENCES:

AND THE UNDERSIGNED DO HEREBY DEDICATE EASEMENTS TO THE CITY OF HAYWARD FOR PUBLIC USE, THE AREAS DESIGNATED AS "WLE" (WATER LINE EASEMENT) FOR INGRESS AND EGRESS, CONSTRUCTION AND MAINTENANCE OF WATER SYSTEM FACILITIES INCLUDING WATER LINES AND APPURTENANCES THERETO; MAINTENANCE OF SAID WATER SYSTEM FACILITIES, WATER LINES AND APPURTENANCES THERETO SHALL BE THE RESPONSIBILITY OF THE CITY OF HAYWARD;

AND THE UNDERSIGNED DO HEREBY DEDICATE EASEMENTS TO THE CITY OF HAYWARD FOR PUBLIC USE. THE AREAS DESIGNATED "SSE" (SANITARY SEWER EASEMENT) FOR SANITARY SEWER PURPOSES. INCLUDING INGRESS AND EGRESS, CONSTRUCTION AND MAINTENANCE OF IMPROVEMENTS, STRUCTURES, AND APPURTENANCES, WHETHER COVERED OR OPEN AND FOR THE CLEARING OF OBSTRUCTIONS AND VEGETATION; MAINTENANCE OF SAID SEWER IMPROVEMENTS, STRUCTURES AND APPURTENANCES THERETO SHALL BE THE RESPONSIBILITY OF THE CITY OF HAYWARD;

AND THE UNDERSIGNED DO HEREBY DEDICATE EASEMENTS TO THE PUBLIC SOLELY FOR EMERGENCY VEHICLE ACCESS OVER, UPON AND ACROSS THOSE AREAS DESIGNATED "EVAE" (EMERGENCY VEHICLE ACCESS EASEMENT);

AND THE UNDERSIGNED DO HEREBY DEDICATE TO THE PUBLIC FOREVER, EASEMENTS WITH THE RIGHT OF INGRESS AND EGRESS FOR ACCESS PURPOSES UPON AND OVER ANY AREA OR STRIP OF LAND DESIGNATED AS AS "PAE" (PUBLIC ACCESS EASEMENT). SAID EASEMENT TO BE KEPT OPEN AND FREE FROM BUILDINGS AND STRUCTURES OF ANY KIND EXCEPT UNDERGROUND UTILITY STRUCTURES WHICH DO NOT CONFLICT WITH THE PURPOSES OF THE EASEMENT.

AND THE UNDERSIGNED DO HEREBY RESERVE THE PARCELS LABELED PARCEL E AND PARCEL F FOR ACCESS, OPEN SPACE, UTILITY, DRAINAGE, WALL/FENCE MAINTENANCE, STORM WATER TREATMENT, AND LANDSCAPING PURPOSES; SAID PARCELS SHALL BE OWNED AND MAINTAINED IN ACCORDANCE WITH THE COVENANTS, CONDITIONS AND RESTRICTIONS GOVERNING TRACT 8445.

AND THE UNDERSIGNED DO HEREBY RESERVE THE AREA DESIGNATED AS PARCEL A, PARCEL B, PARCEL C, AND PARCEL D (DELVE COURT) AS PRIVATE STREETS FOR INGRESS/EGRESS AND PARKING FOR THE BENEFIT OF ALL LOTS IN THIS SUBDIVISION. PRIVATE STREETS ARE NOT OFFERED FOR DEDICATION TO THE PUBLIC AND WILL BE OWNED AND MAINTAINED BY THE HOMEOWNERS ASSOCIATION OF TRACT 8445.

AND THE UNDERSIGNED DO HEREBY RESERVE AN EASEMENT FOR PRIVATE USE OVER THE AREAS DESIGNATED AS "PSDE" (PRIVATE STORM DRAIN EASEMENT) FOR INSTALLATION, OPERATION, USE, MAINTENANCE, REPAIR, REPLACEMENT, RELOCATION, RESTORATION AND REMOVAL OF STORM DRAIN SYSTEM SERVING THIS SUBDIVISION. SAID EASEMENTS SHALL BE OWNED AND MAINTAINED IN ACCORDANCE WITH THE COVENANTS, CONDITIONS AND RESTRICTIONS GOVERNING TRACT 8445.

AND THE UNDERSIGNED DO HEREBY RESERVE AN EASEMENT FOR PRIVATE USE OVER THE AREAS DESIGNATED AS "PIEE" (PRIVATE INGRESS EGRESS EASEMENT) FOR THE BENEFIT OF ALL LOTS IN THIS SUBDIVISION. SAID EASEMENTS SHALL BE OWNED AND MAINTAINED IN ACCORDANCE WITH THE COVENANTS, CONDITIONS AND RESTRICTIONS GOVERNING TRACT 8445.

THIS MAP SHOWS ALL EASEMENTS ON THE PREMISES, OR OF THE RECORD, UNLESS OTHERWISE NOTED.

IN WITNESS WHEREOF. THE UNDERSIGNED HAS CAUSED THIS STATEMENT AND THESE DEDICATIONS TO BE EXECUTED THIS \_\_\_\_\_ DAY OF \_\_\_\_, 20\_\_\_.

SOHAY-HAYWARD, L.P., A DELAWARE LIMITED PARTNERSHIP

- BY: NP-HS LOJV GP II, LLC, A DELAWARE LIMITED LIABILITY COMPANY GENERAL PARTNER NP-HS LOT OPTION JOINT VENTURE II, LLC, A DELAWARE LIMITED LIABILITY COMPANY BY:
- SOLE MEMBER
- BY: HEARTHSTONE PROFESSIONALS PI, L.P., A DELAWARE LIMITED PARTNERSHIP

BY:

STEVEN C. PORATH AUTHORIZED PERSON

2616-010

### **OWNER'S ACKNOWLEDGMENT**

A NOTARY PUBLIC OR OTHER OFFICER COMPLETING THIS CERTIFICATE VERIFIES ONLY THE IDENTITY OF THE INDIVIDUAL WHO SIGNED THE DOCUMENT TO WHICH THIS CERTIFICATE IS ATTACHED, AND NOT THE TRUTHFULNESS, ACCURACY, OR VALIDITY OF THAT DOCUMENT.

STATE OF CALIFORNIA COUNTY OF ALAMEDA }

AUTHORIZED CAPACITY(IES), AND THAT BY HIS/HER/THEIR SIGNATURE(S) ON THE INSTRUMENT THE

FOREGOING PARAGRAPH IS TRUE AND CORRECT.

WITNESS MY HAND:

PRINCIPAL COUNTY OF BUSINESS:

MY COMMISSION NUMBER:

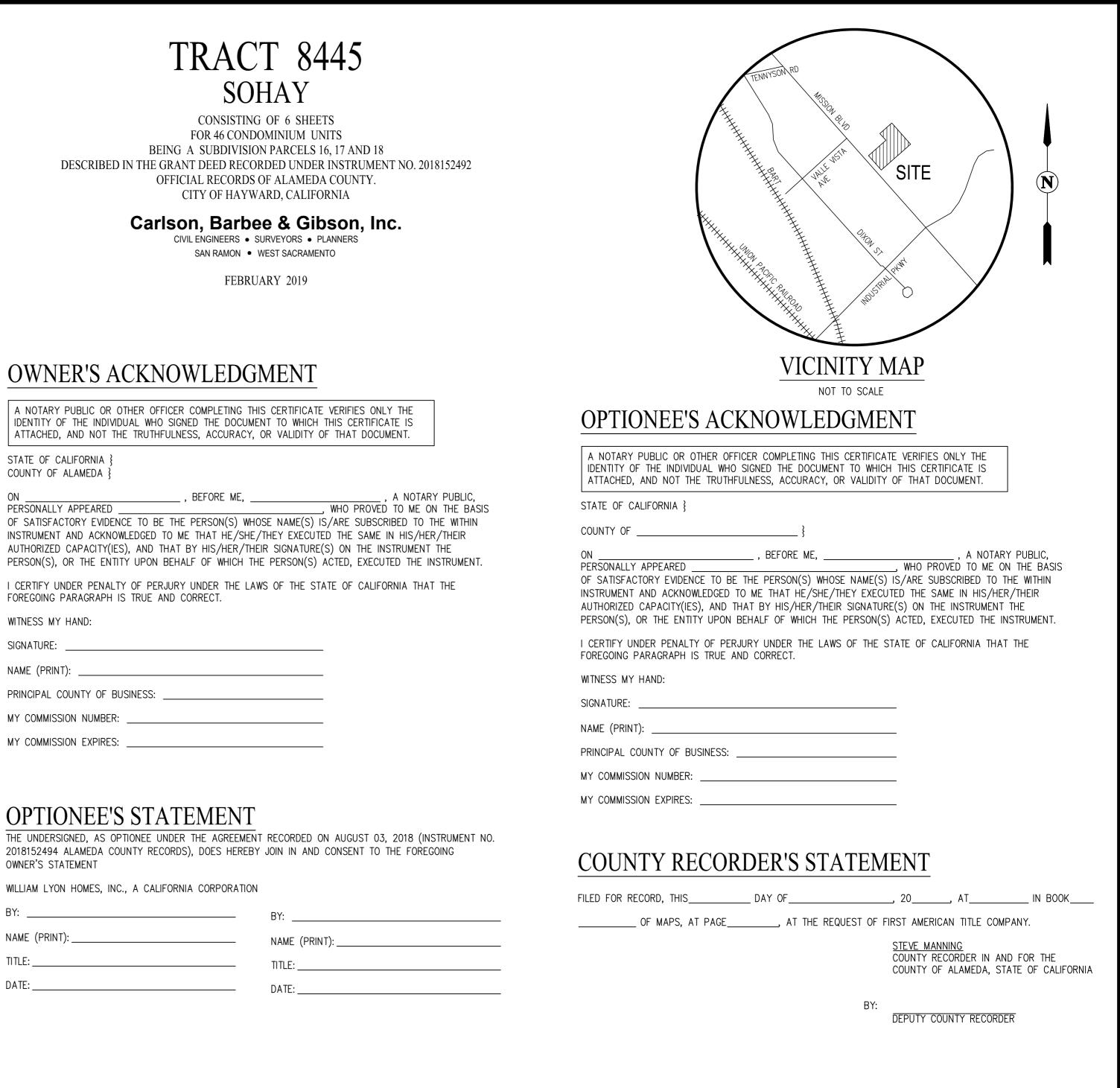
MY COMMISSION EXPIRES:

## **OPTIONEE'S STATEMENT**

2018152494 ALAMEDA COUNTY RECORDS), DOES HEREBY JOIN IN AND CONSENT TO THE FOREGOING OWNER'S STATEMENT

WILLIAM LYON HOMES, INC., A CALIFORNIA CORPORATION

# **Attachment V - Final Maps**



CONSISTING OF 6 SHEETS FOR 46 CONDOMINIUM UNITS BEING A SUBDIVISION PARCELS 16, 17 AND 18 DESCRIBED IN THE GRANT DEED RECORDED UNDER INSTRUMENT NO. 2018152492 OFFICIAL RECORDS OF ALAMEDA COUNTY. CITY OF HAYWARD, CALIFORNIA

## Carlson, Barbee & Gibson, Inc.

# **CITY SURVEYOR'S STATEMENT**

I, DAN S. SCOTT III, CITY SURVEYOR HAVING BEEN AUTHORIZED TO PERFORM THE FUNCTIONS OF THE CITY SURVEYOR OF THE CITY OF HAYWARD, COUNTY OF ALAMEDA, STATE OF CALIFORNIA, DO HEREBY CERTIFY THAT I HAVE EXAMINED THE HEREIN EMBODIED FINAL MAP ENTITLED "TRACT 8445, SOHAY", CITY OF HAYWARD, ALAMEDA COUNTY, CALIFORNIA:

I AM SATISFIED THAT THE SURVEY DATA SHOWN THEREIN IS TECHNICALLY CORRECT.

IN WITNESS WHEREOF, I HEREUNTO SET MY HAND THIS \_\_\_\_\_ DAY OF\_\_\_\_\_, 20\_\_\_\_



DAN S. SCOTT III, PLS 7840 CITY SURVEYOR, CITY OF HAYWARD ALAMEDA COUNTY, STATE OF CALIFORNIA

# SURVEYOR'S STATEMENT

I, MARK H. WEHBER, HEREBY STATE THAT THIS MAP WAS PREPARED BY ME OR UNDER MY DIRECTION AT THE REQUEST OF WILLIAM LYON HOMES, INC. IT IS BASED UPON A FIELD SURVEY PERFORMED BY ME OR UNDER MY DIRECTION ON AUGUST 2017, IN CONFORMANCE WITH THE REQUIREMENTS OF THE SUBDIVISION MAP ACT AND LOCAL ORDINANCE, AND IS TRUE AND COMPLETE AS SHOWN. I HEREBY STATE THAT THIS FINAL MAP SUBSTANTIALLY CONFORMS TO THE CONDITIONALLY APPROVED TENTATIVE MAP (IF ANY) AND APPROVED AMENDMENTS THEREOF, I ALSO HEREBY STATE THAT ALL THE MONUMENTS ARE OF THE CHARACTER AND OCCUPY THE POSITIONS INDICATED OR THAT THEY WILL BE SET IN THOSE POSITIONS BEFORE DECEMBER 31, 2021, AND THAT THE MONUMENTS ARE, OR WILL BE SUFFICIENT TO ENABLE THE SURVEY TO BE RETRACED, AND THAT THIS FINAL MAP SUBSTANTIALLY CONFORMS TO THE CONDITIONALLY APPROVED TENTATIVE MAP. THE GROSS AREA WITHIN THIS MAP IS 1.99 ACRES MORE OR LESS.

DATE



# **CITY ENGINEER'S STATEMENT**

I, ALEX AMERI, INTERIM CITY ENGINEER OF THE CITY OF HAYWARD, DO HEREBY STATE THAT THE HEREIN EMBODIED FINAL MAP, ENTITLED "TRACT 8445 SOHAY", CITY OF HAYWARD, ALAMEDA COUNTY, CALIFORNIA, CONSISTING OF 6 SHEETS, THIS STATEMENT BEING ON SHEET 2 THEREOF; HAS BEEN EXAMINED AND THAT THE SUBDIVISION, AS SHOWN UPON SAID MAP, IS SUBSTANTIALLY THE SAME AS SAID SUBDIVISION APPEARED ON THE APPROVED OR CONDITIONALLY APPROVED TENTATIVE MAP AND ANY APPROVED AMENDMENTS THEREOF: AND THAT ALL PROVISIONS OF THE SUBDIVISION MAP ACT OF THE STATE OF CALIFORNIA AND AMENDMENTS THERETO, AND ANY LOCAL ORDINANCES APPLICABLE AT THE TIME OF APPROVAL OF THE TENTATIVE MAP HAVE BEEN COMPLIED WITH.

IN WITNESS WHEREOF, I HEREUNTO SET MY HAND THIS \_\_\_\_\_ DAY OF\_\_\_\_, 20\_\_\_\_.



ALEX AMERI RCE NO. 40155 INTERIM CITY ENGINEER, CITY OF HAYWARD ALAMEDA COUNTY, STATE OF CALIFORNIA

A SOILS REPORT ON THIS PROPERTY HAS BEEN PREPARED BY ENGEO, INC. ENTITLED "GEOLOGICAL FEASIBILITY REPORT- VALLE VISTA (VARIOUS PARCELS)", PROJECT NO. 12923.000.000 DATED APRIL 27, 2016, WHICH HAS BEEN FILED WITH THE CITY OF HAYWARD

# **TRACT 8445** SOHAY

CIVIL ENGINEERS • SURVEYORS • PLANNERS SAN RAMON • WEST SACRAMENTO

FEBRUARY 2019

# CITY CLERK'S STATEMENT

I, MIRIAM LENS, CITY CLERK AND CLERK OF THE COUNCIL OF THE CITY OF HAYWARD, ALAMEDA COUNTY, STATE OF CALIFORNIA, DO HEREBY CERTIFY THAT THE HEREIN EMBODIED FINAL MAP ENTITLED, "TRACT 8445 SOHAY", CONSISTING OF 6 SHEETS, THIS STATEMENT BEING ON SHEET 2 THEREOF, WAS PRESENTED TO SAID COUNCIL, AS PROVIDED BY LAW, AT A REGULAR MEETING HELD ON THIS DAY OF

, AND THAT SAID COUNCIL DID THEREUPON , BY RESOLUTION NUMBER 20 PASSED AND ADOPTED AT SAID MEETING, APPROVED SAID MAP AND ACCEPTED ON BEHALF OF THE PUBLIC THE EASEMENTS OFFERED FOR DEDICATION AS "PAE" (PUBLIC ACCESS EASEMENT), "PUE" (PUBLIC UTILITY EASEMENT), "WLE" (WATER LINE EASEMENT), "SSE" (SANITARY SEWER EASEMENT), AND "EVAE" (EMERGENCY VEHICLE ACCESS EASEMENT).

IN WITNESS WHEREOF, I HEREUNTO SET MY HAND THIS \_\_\_\_\_ DAY OF\_\_\_\_, 20\_\_\_\_

MARK H. WEHBER, P.L.S. L.S. NO. 7960

> MIRIAM LENS, CITY CLERK AND CLERK OF THE COUNCIL OF THE CITY OF HAYWARD, ALAMEDA COUNTY, STATE OF CALIFORNIA



# CLERK OF THE BOARD OF SUPERVISORS **STATEMENT**

I. ANIKA CAMPBELL-BELTON, CLERK OF THE BOARD OF SUPERVISORS OF THE COUNTY OF ALAMEDA. STATE OF CALIFORNIA. DO HEREBY CERTIFY. AS CHECKED BELOW THAT:

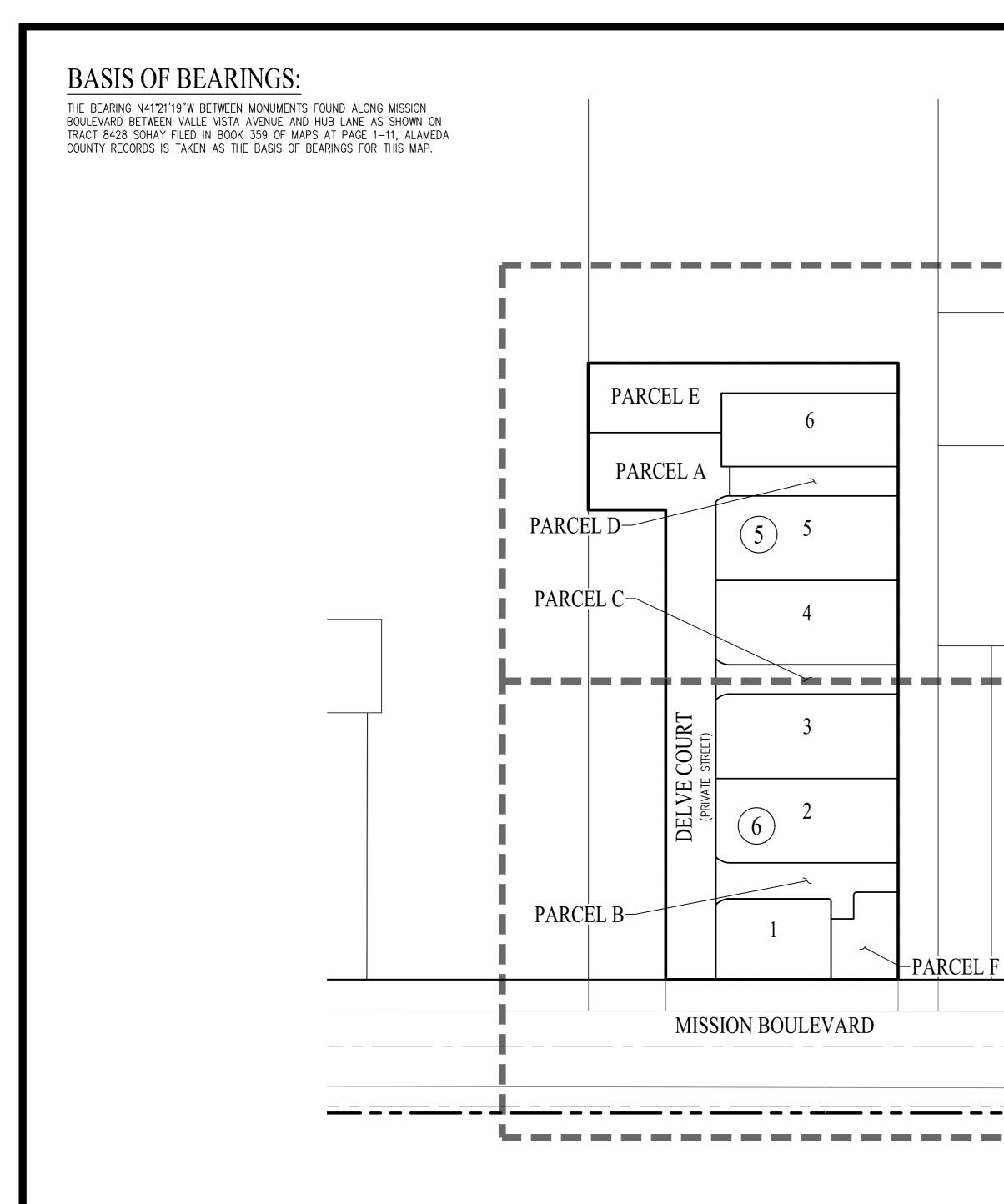
AN APPROVED BOND HAS BEEN FILED WITH THE SUPERVISORS OF THE SAID COUNTY AND STATE CONDITIONED FOR PAYMENT OF ALL TAXES AND SPECIAL IN THE AMOUNT OF \$ ASSESSMENTS COLLECTED AS TAXES, WHICH ARE NOT A LIEN AGAINST SAID LAND OR ANY PART THEREOF BUT NOT YET PAYABLE AND WAS DULY APPROVED BY SAID BOARD IN SAID AMOUNT.

ALL TAXES AND SPECIAL ASSESSMENTS COLLECTED AS TAXES HAVE BEEN PAID AS CERTIFIED BY THE TREASURER-TAX COLLECTOR OF THE COUNTY OF ALAMEDA.

IN WITNESS WHEREOF. I HEREUNTO SET MY HAND THIS \_\_\_\_\_ DAY OF\_\_\_\_\_, 20\_\_\_.

ANIKA CAMPBELL-BELTON CLERK OF THE BOARD OF SUPERVISORS COUNTY OF ALAMEDA, CALIFORNIA

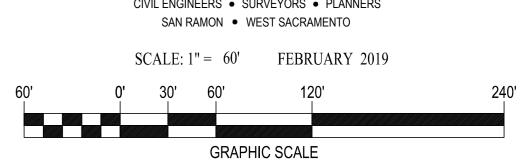
DEPUTY CLERK



# TRACT 8445 SOHAY

CONSISTING OF 6 SHEETS FOR 46 CONDOMINIUM UNITS BEING A SUBDIVISION PARCELS 16, 17 AND 18 DESCRIBED IN THE GRANT DEED RECORDED UNDER INSTRUMENT NO. 2018152492 OFFICIAL RECORDS OF ALAMEDA COUNTY. CITY OF HAYWARD, CALIFORNIA

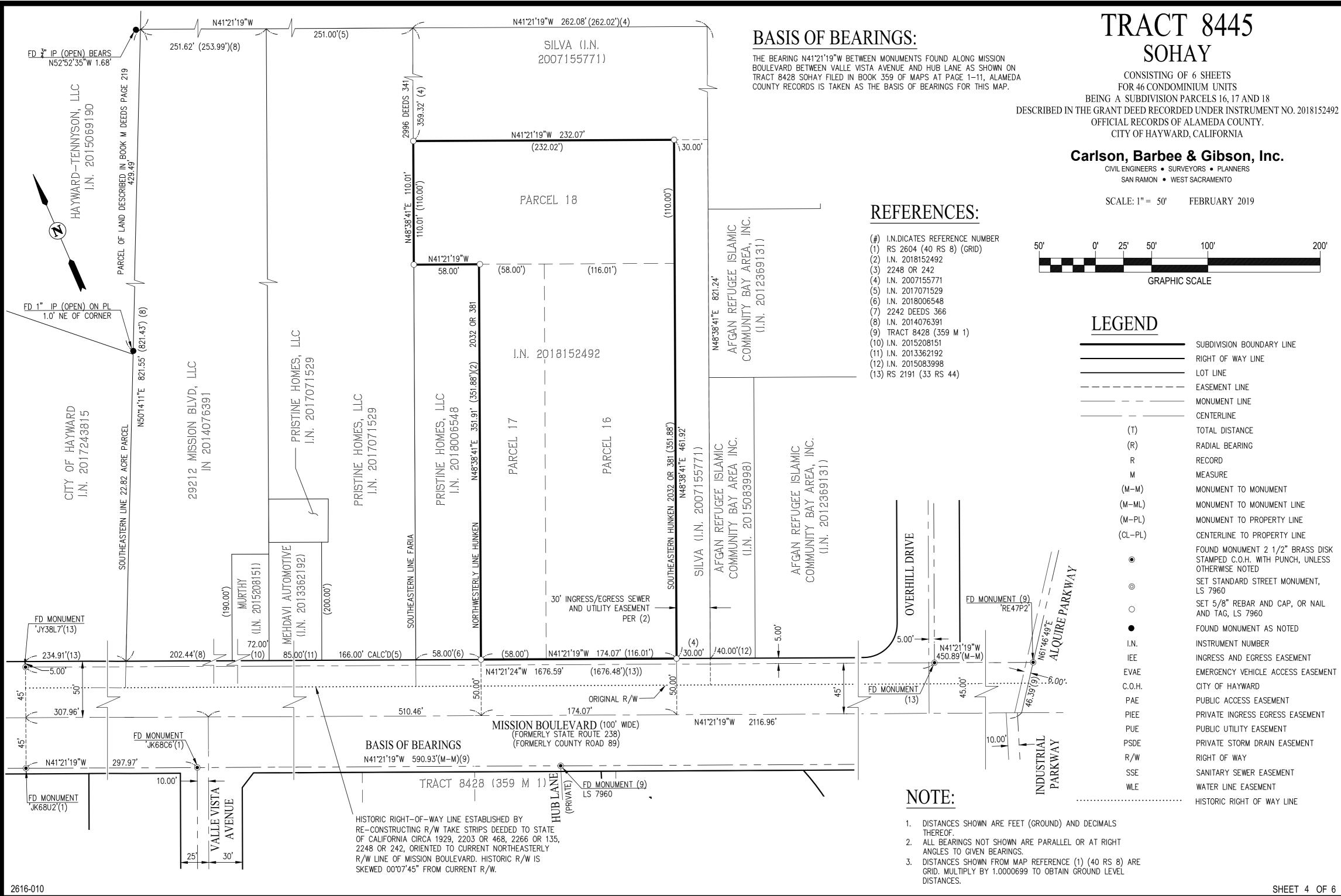
### Carlson, Barbee & Gibson, Inc. CIVIL ENGINEERS • SURVEYORS • PLANNERS



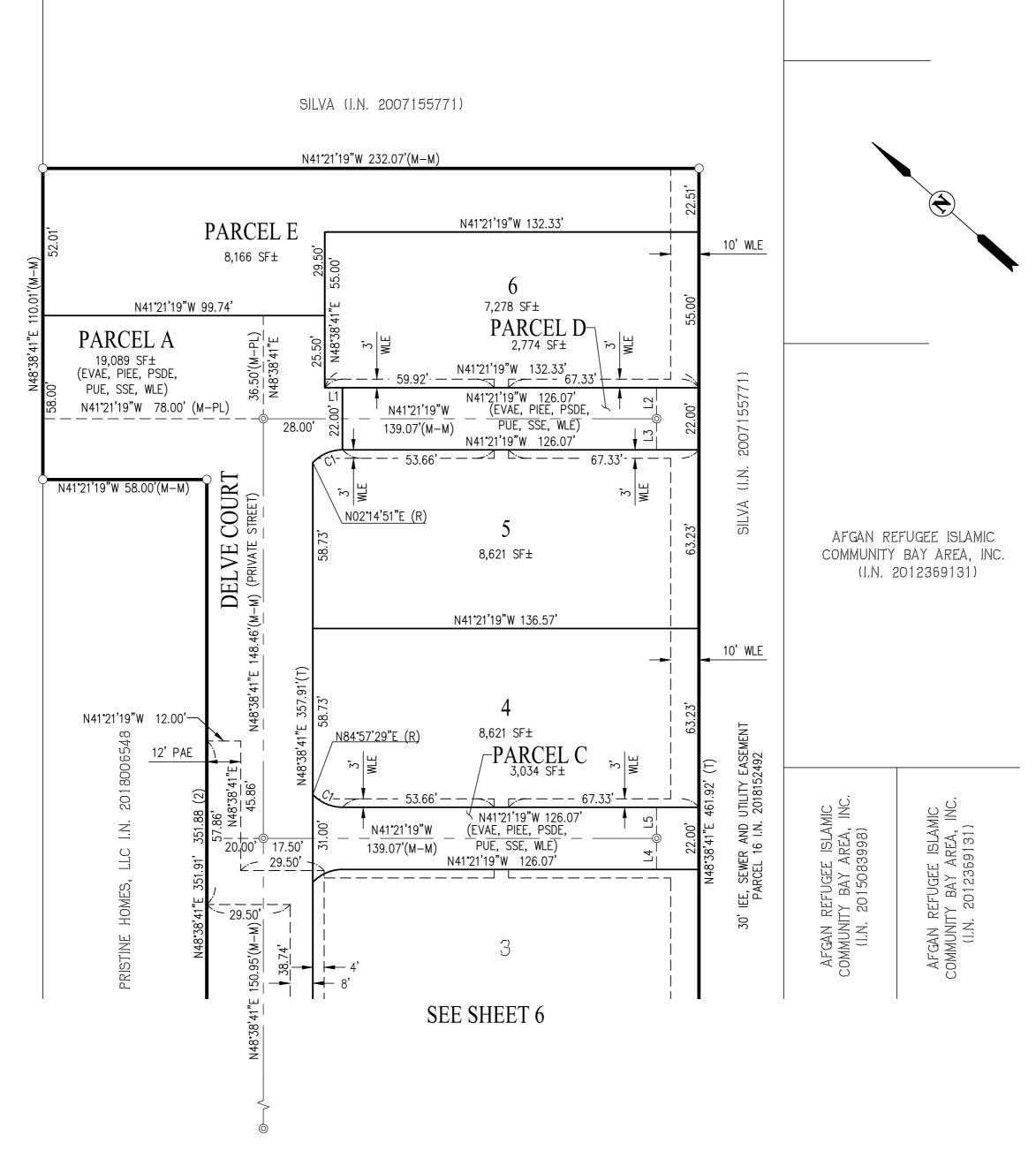
# LEGEND

|         | SUBDIVISION BOUNDARY LINE  |
|---------|--|
|         | RIGHT OF WAY LINE  |
|         | LOT LINE   |
|         | EASEMENT LINE  |
|         | MONUMENT LINE  |
|         | CENTERLINE   |
| (T)     | TOTAL DISTANCE   |
| (R)     | RADIAL BEARING   |
| R       | RECORD   |
| М       | MEASURE  |
| (M-M)   | MONUMENT TO MONUMENT   |
| (M-ML)  | MONUMENT TO MONUMENT LINE  |
| (M-PL)  | MONUMENT TO PROPERTY LINE  |
| (CL-PL) | CENTERLINE TO PROPERTY LINE  |
| ۲       | FOUND MONUMENT 2 1/2" BRASS DISK<br>STAMPED C.O.H. WITH PUNCH, UNLESS<br>OTHERWISE NOTED |
| Ø       | SET STANDARD STREET MONUMENT,<br>LS 7960   |
| 0       | SET 5/8" REBAR AND CAP, OR NAIL<br>AND TAG, LS 7960                                      |
| •       | FOUND MONUMENT AS NOTED  |
| I.N.    | INSTRUMENT NUMBER  |
| IEE     | INGRESS AND EGRESS EASEMENT  |
| EVAE    | EMERGENCY VEHICLE ACCESS EASEMENT  |
| С.О.Н.  | CITY OF HAYWARD  |
| PAE     | PUBLIC ACCESS EASEMENT   |
| PIEE    | PRIVATE INGRESS EGRESS EASEMENT  |
| PUE     | PUBLIC UTILITY EASEMENT  |
| PSDE    | PRIVATE STORM DRAIN EASEMENT   |
| R/W     | RIGHT OF WAY   |
| SSE     | SANITARY SEWER EASEMENT  |
| WLE     | WATER LINE EASEMENT  |
|         | SHEET LIMIT  |
| (6)     | SHEET NUMBER   |









| CURVE TABLE |    |                |                  |      |        |    |
|-------------|----|----------------|------------------|------|--------|----|
| NO          | RA | DIUS           | DELTA            |      | LENGTH |    |
| C1          | 14 | .50'           | 46 <b>°</b> 23'5 | 0"   | 11.74  | ť, |
| LINE TABLE  |    |                |                  |      |        |    |
|             | NO | BEARING LENGTH |                  | NGTH |        |    |

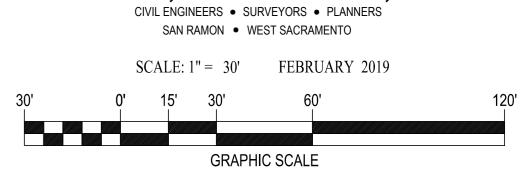
| L1 | N41°21'19"W          | 6.26'  |
|----|----------------------|--------|
| L2 | N48 <b>°</b> 38'41"E | 11.00' |
| L3 | N48 <b>°</b> 38'41"E | 11.00' |
| L4 | N48°38'41"E          | 11.00' |
| L5 | N48°38'41"E          | 11.00' |
|    |                      |        |

PRISTINE HOMES, LLC (I.N. 2017071529)



CONSISTING OF 6 SHEETS FOR 46 CONDOMINIUM UNITS BEING A SUBDIVISION PARCELS 16, 17 AND 18 DESCRIBED IN THE GRANT DEED RECORDED UNDER INSTRUMENT NO. 2018152492 OFFICIAL RECORDS OF ALAMEDA COUNTY. CITY OF HAYWARD, CALIFORNIA

### Carlson, Barbee & Gibson, Inc.



## **BASIS OF BEARINGS:**

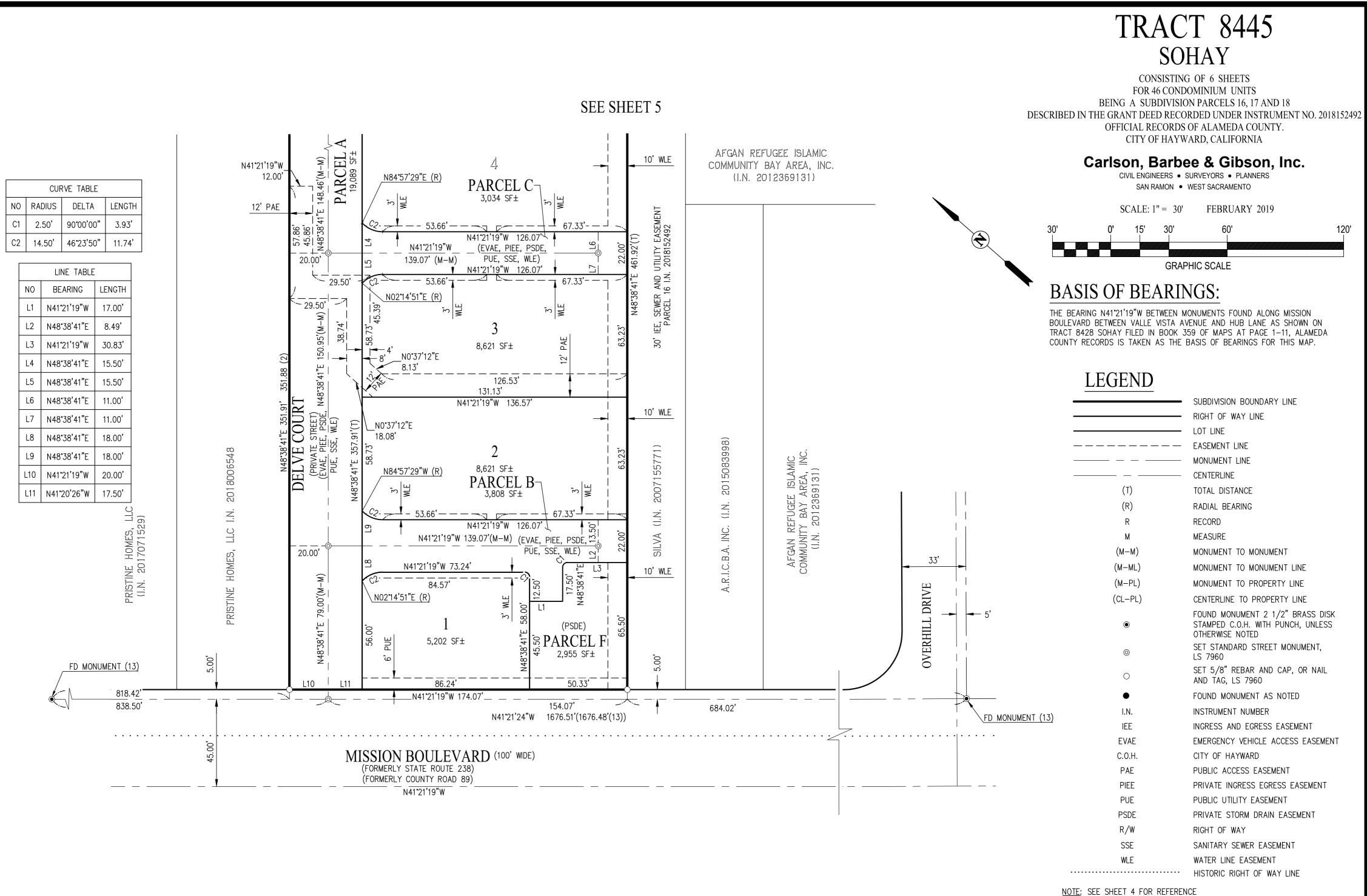
THE BEARING N41°21'19"W BETWEEN MONUMENTS FOUND ALONG MISSION BOULEVARD BETWEEN VALLE VISTA AVENUE AND HUB LANE AS SHOWN ON TRACT 8428 SOHAY FILED IN BOOK 359 OF MAPS AT PAGE 1–11, ALAMEDA COUNTY RECORDS IS TAKEN AS THE BASIS OF BEARINGS FOR THIS MAP.

# LEGEND

|                        | SUBDIVISION BOUNDARY LINE  |  |
|------------------------|--|--|
|                        | RIGHT OF WAY LINE  |  |
|                        | LOT LINE   |  |
|                        | EASEMENT LINE  |  |
|                        | MONUMENT LINE  |  |
|                        | CENTERLINE   |  |
| (T)                    | TOTAL DISTANCE   |  |
| (R)                    | RADIAL BEARING   |  |
| R                      | RECORD   |  |
| M                      | MEASURE  |  |
| (M-M)                  | MONUMENT TO MONUMENT   |  |
| (M-ML)                 | MONUMENT TO MONUMENT LINE  |  |
| (M-PL)                 | MONUMENT TO PROPERTY LINE  |  |
| (M + L)<br>(CL-PL)     | CENTERLINE TO PROPERTY LINE  |  |
|                        |  |  |
| ۲                      | FOUND MONUMENT 2 1/2" BRASS DISK<br>STAMPED C.O.H. WITH PUNCH, UNLESS<br>OTHERWISE NOTED |  |
| 0                      | SET STANDARD STREET MONUMENT,<br>LS 7960   |  |
| 0                      | SET 5/8" REBAR AND CAP, OR NAIL<br>AND TAG, LS 7960                                      |  |
| •                      | FOUND MONUMENT AS NOTED  |  |
| I.N.                   | INSTRUMENT NUMBER  |  |
| IEE                    | INGRESS AND EGRESS EASEMENT  |  |
| EVAE                   | EMERGENCY VEHICLE ACCESS EASEMENT  |  |
| C.O.H.                 | CITY OF HAYWARD  |  |
| PAE                    | PUBLIC ACCESS EASEMENT   |  |
| PIEE                   | PRIVATE INGRESS EGRESS EASEMENT  |  |
| PUE                    | PUBLIC UTILITY EASEMENT  |  |
| PSDE                   | PRIVATE STORM DRAIN EASEMENT   |  |
| R/W                    | RIGHT OF WAY   |  |
| SSE                    | SANITARY SEWER EASEMENT  |  |
| WLE                    | WATER LINE EASEMENT  |  |
| SEE SHEET 4 FOR REFERE | NCE  |  |

NOTES: SEE SHEET 4 FOR REFERENCE AND NOTE





AND NOTE

SHEET 6 OF 6



## **OWNER'S STATEMENT**

THE UNDERSIGNED, SOHAY-HAYWARD, L.P., DOES HEREBY STATE THAT THEY ARE THE OWNERS OF THE LAND DELINEATED AND EMBRACED WITHIN THE EXTERIOR BOUNDARY LINES OF THE HEREIN EMBODIED MAP ENTITLED "TRACT 8446 SOHAY", CITY OF HAYWARD, COUNTY OF ALAMEDA, CALIFORNIA" CONSISTING OF 4 SHEETS, THIS STATEMENT BEING ON SHEET ONE (1) THEREOF; THAT SAID UNDERSIGNED ACQUIRED TITLE TO SAID LAND BY VIRTUE OF THAT GRANT DEED RECORDED AUGUST 3, 2018, AS INSTRUMENT NUMBER 2018-152492, OFFICIAL RECORDS OF ALAMEDA COUNTY, CALIFORNIA, AND THAT SAID UNDERSIGNED HAS CAUSED SAID MAP TO BE PREPARED FOR RECORD; AND THAT SAID UNDERSIGNED CONSENTS TO THE PREPARATION AND FILING OF THIS MAP:

AND THE UNDERSIGNED DO HEREBY DEDICATE TO THE PUBLIC FOREVER, EASEMENTS FOR THE USE AND PURPOSE OF PUBLIC STREETS, THE PARCEL(S) OF LAND LYING WITHIN THE BOUNDARY OF TRACT 8446 SOHAY DESIGNATED AS VALLE VISTA PUBLIC STREET DEDICATION.

AND THE UNDERSIGNED DO HEREBY DEDICATE TO THE PUBLIC FOREVER, EASEMENTS WITH THE RIGHT OF INGRESS AND EGRESS FOR THE PURPOSE OF CONSTRUCTION AND MAINTENANCE OF APPLICABLE STRUCTURES AND APPURTENANCES UNDER, UPON AND OVER ANY AREA OR STRIP OF LAND DESIGNATED AS "PUE" (PUBLIC UTILITY EASEMENT), AS DELINEATED WITHIN THE EXTERIOR BOUNDARY OF THIS MAP; AND THAT SAID AREAS OR STRIPS OF LAND ARE TO BE KEPT OPEN AND FREE FROM BUILDINGS OR STRUCTURES OF ANY KIND, EXCEPT APPLICABLE UTILITY STRUCTURES, DRAINAGE FACILITIES, SEWER FACILITIES, WATER FACILITIES, IRRIGATION SYSTEMS, APPURTENANCES, AND LAWFUL FENCES:

AND THE UNDERSIGNED DO HEREBY DEDICATE EASEMENTS TO THE CITY OF HAYWARD FOR PUBLIC USE, THE AREAS DESIGNATED AS "WLE" (WATER LINE EASEMENT) FOR INGRESS AND EGRESS, CONSTRUCTION AND MAINTENANCE OF WATER SYSTEM FACILITIES INCLUDING WATER LINES AND APPURTENANCES THERETO; MAINTENANCE OF SAID WATER SYSTEM FACILITIES. WATER LINES AND APPURTENANCES THERETO SHALL BE THE RESPONSIBILITY OF THE CITY OF HAYWARD:

AND THE UNDERSIGNED DO HEREBY DEDICATE EASEMENTS TO THE CITY OF HAYWARD FOR PUBLIC USE. THE AREAS DESIGNATED "SSE" (SANITARY SEWER EASEMENT) FOR SANITARY SEWER PURPOSES. INCLUDING INGRESS AND EGRESS. CONSTRUCTION AND MAINTENANCE OF IMPROVEMENTS. STRUCTURES. AND APPURTENANCES, WHETHER COVERED OR OPEN AND FOR THE CLEARING OF OBSTRUCTIONS AND VEGETATION: MAINTENANCE OF SAID SEWER IMPROVEMENTS, STRUCTURES AND APPURTENANCES THERETO SHALL BE THE RESPONSIBILITY OF THE CITY OF HAYWARD;

AND THE UNDERSIGNED DO HEREBY DEDICATE EASEMENTS TO THE PUBLIC SOLELY FOR EMERGENCY VEHICLE ACCESS OVER, UPON AND ACROSS THOSE AREAS DESIGNATED "EVAE" (EMERGENCY VEHICLE ACCESS EASEMENT); END OF PUBLIC DEDICATIONS;

AND THE UNDERSIGNED DO HEREBY RESERVE THE PARCEL DESIGNATED AS PARCEL E FOR ACCESS, OPEN SPACE, UTILITY, DRAINAGE, WALL/FENCE MAINTENANCE, AND LANDSCAPING PURPOSES. SAID PARCEL SHALL BE OWNED AND MAINTAINED IN ACCORDANCE WITH THE COVENANTS, CONDITIONS AND RESTRICTIONS GOVERNING TRACT 8446;

AND THE UNDERSIGNED DO HEREBY RESERVE THE PARCELS DESIGNATED AS PARCEL A (TRACE LANE), PARCEL B, PARCEL C, AND PARCEL D AS PRIVATE STREETS FOR INGRESS/EGRESS AND PARKING FOR THE BENEFIT OF ALL LOTS IN THIS SUBDIVISION. PRIVATE STREETS ARE NOT OFFERED FOR DEDICATION TO THE PUBLIC AND WILL BE OWNED AND MAINTAINED BY THE HOMEOWNER'S ASSOCIATION OF TRACT 8446;

AND THE UNDERSIGNED DO HEREBY RESERVE AN EASEMENT FOR PRIVATE USE OVER THE AREAS DESIGNATED AS "PSDE" (PRIVATE STORM DRAINAGE EASEMENT) FOR INSTALLATION, OPERATION, USE, MAINTENANCE, REPAIR REPLACEMENT, RELOCATION, RESTORATION AND REMOVAL OF STORM DRAIN SYSTEM SERVING THIS SUBDIVISION. SAID EASEMENTS SHALL BE OWNED AND MAINTAINED IN ACCORDANCE WITH THE COVENANTS, CONDITIONS AND RESTRICTIONS GOVERNING TRACT 8446;

AND THE UNDERSIGNED DO HEREBY RESERVE AN EASEMENT FOR PRIVATE USE OVER THE AREAS DESIGNATED AS "PIEE" (PRIVATE INGRESS EGRESS EASEMENT) FOR THE BENEFIT OF ALL LOTS IN THIS SUBDIVISION. SAID EASEMENTS SHALL BE OWNED AND MAINTAINED IN ACCORDANCE WITH THE COVENANTS, CONDITIONS AND RESTRICTIONS GOVERNING TRACT 8446.

THIS MAP SHOWS ALL EASEMENTS ON THE PREMISES. OR OF THE RECORD, UNLESS OTHERWISE NOTED.

IN WITNESS WHEREOF, THE UNDERSIGNED HAS CAUSED THIS STATEMENT AND THESE DEDICATIONS TO BE EXECUTED THIS \_\_\_\_\_ DAY OF \_\_\_\_\_, 20\_\_\_\_.

SOHAY-HAYWARD, L.P., A DELAWARE LIMITED PARTNERSHIP

- BY: NP-HS LOJV GP II, LLC, A DELAWARE LIMITED LIABILITY COMPANY GENERAL PARTNER
- BY: NP-HS LOT OPTION JOINT VENTURE II. LLC. A DELAWARE LIMITED LIABILITY COMPANY SOLE MEMBER
- BY: HEARTHSTONE PROFESSIONALS PI, L.P., A DELAWARE LIMITED PARTNERSHIP

STEVEN C. PORATH AUTHORIZED PERSON

CONSISTING OF 4 SHEETS FOR 30 CONDOMINIUM UNITS BEING A SUBDIVISION OF PARCEL 1, 2 AND 3 DESCRIBED IN THE GRANT DEED RECORDED UNDER INSTRUMENT NO. 2018152492 OFFICIAL RECORDS OF ALAMEDA COUNTY. CITY OF HAYWARD, CALIFORNIA

## **OWNER'S ACKNOWLEDGMENT**

A NOTARY PUBLIC OR OTHER OFFICER COMPLETIN IDENTITY OF THE INDIVIDUAL WHO SIGNED THE DO ATTACHED, AND NOT THE TRUTHFULNESS, ACCURA

STATE OF CALIFORNIA } COUNTY OF ALAMEDA }

ON \_\_, BEFORE ME, \_\_\_\_\_ , A NOTARY PUBLIC, PERSONALLY APPEARED , WHO PROVED TO ME ON THE BASIS OF SATISFACTORY EVIDENCE TO BE THE PERSON(S) WHOSE NAME(S) IS/ARE SUBSCRIBED TO THE WITHIN INSTRUMENT AND ACKNOWLEDGED TO ME THAT HE/SHE/THEY EXECUTED THE SAME IN HIS/HER/THEIR AUTHORIZED CAPACITY(IES), AND THAT BY HIS/HER/THEIR SIGNATURE(S) ON THE INSTRUMENT THE PERSON(S), OR THE ENTITY UPON BEHALF OF WHICH THE PERSON(S) ACTED, EXECUTED THE INSTRUMENT.

I CERTIFY UNDER PENALTY OF PERJURY UNDER THE LAWS OF THE STATE OF CALIFORNIA THAT THE FOREGOING PARAGRAPH IS TRUE AND CORRECT.

WITNESS MY HAND:

SIGNATURE:

NAME (PRINT): \_\_\_\_\_

PRINCIPAL COUNTY OF BUSINESS:

MY COMMISSION NUMBER:

MY COMMISSION EXPIRES:

# **OPTIONEE'S STATEMENT**

THE UNDERSIGNED, AS OPTIONEE UNDER THE AGREEMENT RECORDED ON AUGUST 03, 2018 (INSTRUMENT NO. 2018152494 ALAMEDA COUNTY RECORDS), DOES HEREBY JOIN IN AND CONSENT TO THE FOREGOING OWNER'S STATEMENT

WILLIAM LYON HOMES, INC., A CALIFORNIA CORPORATION

BY: \_\_\_\_\_

NAME (PRINT): \_\_\_\_\_

TITLE:

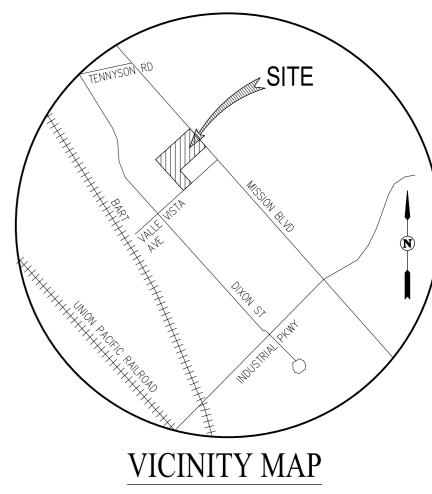
DATE: \_\_\_\_\_

# **TRACT 8446** SOHAY

### Carlson, Barbee & Gibson, Inc.

CIVIL ENGINEERS • SURVEYORS • PLANNERS SAN RAMON • WEST SACRAMENTO

FEBRUARY 2019



NOT TO SCALE

| NG THIS CERTIFICATE VERIFIES ONLY THI | Ξ |
|---------------------------------------|---|
| OCUMENT TO WHICH THIS CERTIFICATE IS  | 5 |
| RACY, OR VALIDITY OF THAT DOCUMENT.   |   |

| <br>BY:           |
|-------------------|
| <br>NAME (PRINT): |
| <br>TITLE:        |
| <br>DATE:         |
|                   |

# **OPTIONEE'S ACKNOWLEDGMENT**

A NOTARY PUBLIC OR OTHER OFFICER COMPLETING THIS CERTIFICATE VERIFIES ONLY THE IDENTITY OF THE INDIVIDUAL WHO SIGNED THE DOCUMENT TO WHICH THIS CERTIFICATE IS ATTACHED, AND NOT THE TRUTHFULNESS, ACCURACY, OR VALIDITY OF THAT DOCUMENT.

STATE OF CALIFORNIA }

| COUNTY OF   | }  |   |
|---|--|---|
| ON<br>PERSONALLY APPEARED<br>OF SATISFACTORY EVIDENCE TO BE TH<br>INSTRUMENT AND ACKNOWLEDGED TO M<br>AUTHORIZED CAPACITY(IES), AND THAT<br>PERSON(S), OR THE ENTITY UPON BEH | E PERSON(S) WHOSE NAME(S)<br>ME THAT HE/SHE/THEY EXECU<br>"BY HIS/HER/THEIR SIGNATUF | JTED THE SAME IN HIS/HER/THEIR<br>RE(S) ON THE INSTRUMENT THE |
| I CERTIFY UNDER PENALTY OF PERJUR<br>FOREGOING PARAGRAPH IS TRUE AND  |  | STATE OF CALIFORNIA THAT THE                                  |
| WITNESS MY HAND:  |  |   |
| SIGNATURE:  |  |   |
| NAME (PRINT):   |  |   |
| PRINCIPAL COUNTY OF BUSINESS:   |  |   |

COUNTY RECORDER'S STATEMENT

MY COMMISSION NUMBER:

MY COMMISSION EXPIRES: \_\_\_\_

FILED FOR RECORD, THIS\_\_\_\_\_ DAY OF\_\_\_\_\_, 20\_\_\_, AT\_\_\_\_ IN BOOK\_\_\_\_

\_\_\_\_\_OF MAPS, AT PAGE\_\_\_\_\_, AT THE REQUEST OF FIRST AMERICAN TITLE COMPANY.

BY:

MELISSA WILK COUNTY RECORDER IN AND FOR THE COUNTY OF ALAMEDA, STATE OF CALIFORNIA

DEPUTY COUNTY RECORDER

CONSISTING OF 4 SHEETS FOR 30 CONDOMINIUM UNITS BEING A SUBDIVISION OF PARCEL 1, 2 AND 3 DESCRIBED IN THE GRANT DEED RECORDED UNDER INSTRUMENT NO. 2018152492 OFFICIAL RECORDS OF ALAMEDA COUNTY. CITY OF HAYWARD, CALIFORNIA

### Carlson, Barbee & Gibson, Inc.

# **CITY SURVEYOR'S STATEMENT**

I, DAN S. SCOTT III, CITY SURVEYOR HAVING BEEN AUTHORIZED TO PERFORM THE FUNCTIONS OF THE CITY SURVEYOR OF THE CITY OF HAYWARD, COUNTY OF ALAMEDA, STATE OF CALIFORNIA, DO HEREBY CERTIFY THAT I HAVE EXAMINED THE HEREIN EMBODIED FINAL MAP ENTITLED "TRACT 8446, SOHAY", CITY OF HAYWARD. ALAMEDA COUNTY. CALIFORNIA:

I AM SATISFIED THAT THE SURVEY DATA SHOWN THEREIN IS TECHNICALLY CORRECT.

IN WITNESS WHEREOF, I HEREUNTO SET MY HAND THIS \_\_\_\_\_ DAY OF\_\_\_\_\_, 20\_\_\_\_.



DAN S. SCOTT III, PLS 7840 CITY SURVEYOR, CITY OF HAYWARD ALAMEDA COUNTY, STATE OF CALIFORNIA

# SURVEYOR'S STATEMENT

I, MARK H. WEHBER, HEREBY STATE THAT THIS MAP WAS PREPARED BY ME OR UNDER MY DIRECTION AT THE REQUEST OF WILLIAM LYON HOMES, INC., IT IS BASED UPON A FIELD SURVEY PERFORMED BY ME OR UNDER MY DIRECTION ON AUGUST 2017, IN CONFORMANCE WITH THE REQUIREMENTS OF THE SUBDIVISION MAP ACT AND LOCAL ORDINANCE, AND IS TRUE AND COMPLETE AS SHOWN. I HEREBY STATE THAT THIS FINAL MAP SUBSTANTIALLY CONFORMS TO THE CONDITIONALLY APPROVED TENTATIVE MAP (IF ANY) AND APPROVED AMENDMENTS THEREOF, I ALSO HEREBY STATE THAT ALL THE MONUMENTS ARE OF THE CHARACTER AND OCCUPY THE POSITIONS INDICATED OR THAT THEY WILL BE SET IN THOSE POSITIONS BEFORE DECEMBER 31, 2021, AND THAT THE MONUMENTS ARE, OR WILL BE SUFFICIENT TO ENABLE THE SURVEY TO BE RETRACED, AND THAT THIS FINAL MAP SUBSTANTIALLY CONFORMS TO THE CONDITIONALLY APPROVED TENTATIVE MAP. THE GROSS AREA WITHIN THIS MAP IS 1.37 ACRES MORE OR LESS.

DATE



# **CITY ENGINEER'S STATEMENT**

I, ALEX AMERI, INTERIM CITY ENGINEER OF THE CITY OF HAYWARD, DO HEREBY STATE THAT THE HEREIN EMBODIED FINAL MAP, ENTITLED "TRACT 8446 SOHAY", CITY OF HAYWARD, ALAMEDA COUNTY, CALIFORNIA, CONSISTING OF 4 SHEETS, THIS STATEMENT BEING ON SHEET 2 THEREOF; HAS BEEN EXAMINED AND THAT THE SUBDIVISION, AS SHOWN UPON SAID MAP, IS SUBSTANTIALLY THE SAME AS SAID SUBDIVISION APPEARED ON THE APPROVED OR CONDITIONALLY APPROVED TENTATIVE MAP AND ANY APPROVED AMENDMENTS THEREOF; AND THAT ALL PROVISIONS OF THE SUBDIVISION MAP ACT OF THE STATE OF CALIFORNIA AND AMENDMENTS THERETO, AND ANY LOCAL ORDINANCES APPLICABLE AT THE TIME OF APPROVAL OF THE TENTATIVE MAP HAVE BEEN COMPLIED WITH.

IN WITNESS WHEREOF, I HEREUNTO SET MY HAND THIS \_\_\_\_\_ DAY OF\_\_\_\_, 20\_\_\_\_.



ALEX AMERI RCE NO. 40155 INTERIM CITY ENGINEER, CITY OF HAYWARD ALAMEDA COUNTY, STATE OF CALIFORNIA

# SOIL / GEOTECHNICAL REPORT NOTE

A SOILS REPORT ON THIS PROPERTY HAS BEEN PREPARED BY ENGEO, INC. ENTITLED "GEOLOGICAL FEASIBILITY REPORT- VALLE VISTA (VARIOUS PARCELS)", PROJECT NO. 12923.000.000 DATED APRIL 27, 2016, WHICH HAS BEEN FILED WITH THE CITY OF HAYWARD.

# **TRACT 8446** SOHAY

CIVIL ENGINEERS • SURVEYORS • PLANNERS SAN RAMON • WEST SACRAMENTO

FEBRUARY 2019

MARK H. WEHBER. P.L.S. L.S. NO. 7960

# CITY CLERK'S STATEMENT

I, MIRIAM LENS, CITY CLERK AND CLERK OF THE COUNCIL OF THE CITY OF HAYWARD, ALAMEDA COUNTY, STATE OF CALIFORNIA, DO HEREBY CERTIFY THAT THE HEREIN EMBODIED FINAL MAP ENTITLED, "TRACT 8446, SOHAY", CONSISTING OF 4 SHEETS, THIS STATEMENT BEING ON SHEET 2 THEREOF, WAS PRESENTED TO SAID COUNCIL, AS PROVIDED BY LAW, AT A REGULAR MEETING HELD ON THIS \_ DAY OF

, AND THAT SAID COUNCIL DID THEREUPON, BY RESOLUTION NUMBER 20 PASSED AND ADOPTED AT SAID MEETING, APPROVED SAID MAP AND ACCEPTED ON BEHALF OF THE PUBLIC FOR STREET PURPOSES, THE PARCEL(S) OF LAND LYING WITHIN THE BOUNDARY OF TRACT 8446 SOHAY DESIGNATED AS VALLE VISTA PUBLIC STREET DEDICATION, AND ACCEPT ON BEHALF OF THE PUBLIC THE EASEMENTS OFFERED FOR DEDICATION AS "PUE" (PUBLIC UTILITY EASEMENT), "WLE" (WATER LINE EASEMENT), "SSE" (SANITARY SEWER EASEMENT), AND "EVAE" (EMERGENCY VEHICLE ACCESS EASEMENT).

IN WITNESS WHEREOF, I HEREUNTO SET MY HAND THIS \_\_\_\_\_ DAY OF\_\_\_\_, 20\_\_\_\_.

MIRIAM LENS, CITY CLERK AND CLERK OF THE COUNCIL OF THE CITY OF HAYWARD, ALAMEDA COUNTY, STATE OF CALIFORNIA

# CLERK OF THE BOARD OF SUPERVISORS **STATEMENT**

I, ANIKA CAMPBELL-BELTON, CLERK OF THE BOARD OF SUPERVISORS OF THE COUNTY OF ALAMEDA, STATE OF CALIFORNIA, DO HEREBY CERTIFY, AS CHECKED BELOW THAT:

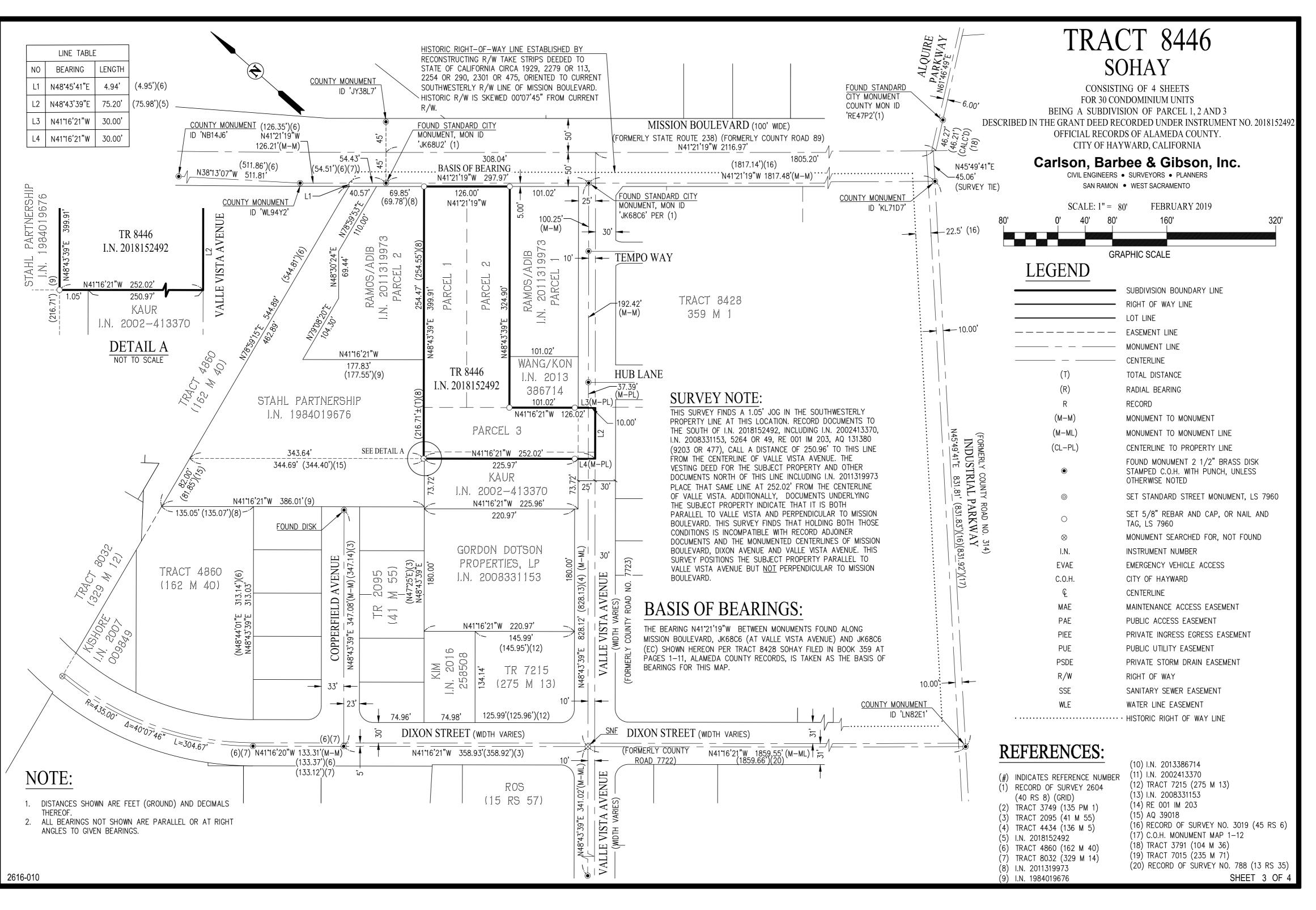
[ ] AN APPROVED BOND HAS BEEN FILED WITH THE SUPERVISORS OF THE SAID COUNTY AND STATE \_\_\_ CONDITIONED FOR PAYMENT OF ALL TAXES AND SPECIAL IN THE AMOUNT OF \$ ASSESSMENTS COLLECTED AS TAXES, WHICH ARE NOT A LIEN AGAINST SAID LAND OR ANY PART THEREOF BUT NOT YET PAYABLE AND WAS DULY APPROVED BY SAID BOARD IN SAID AMOUNT.

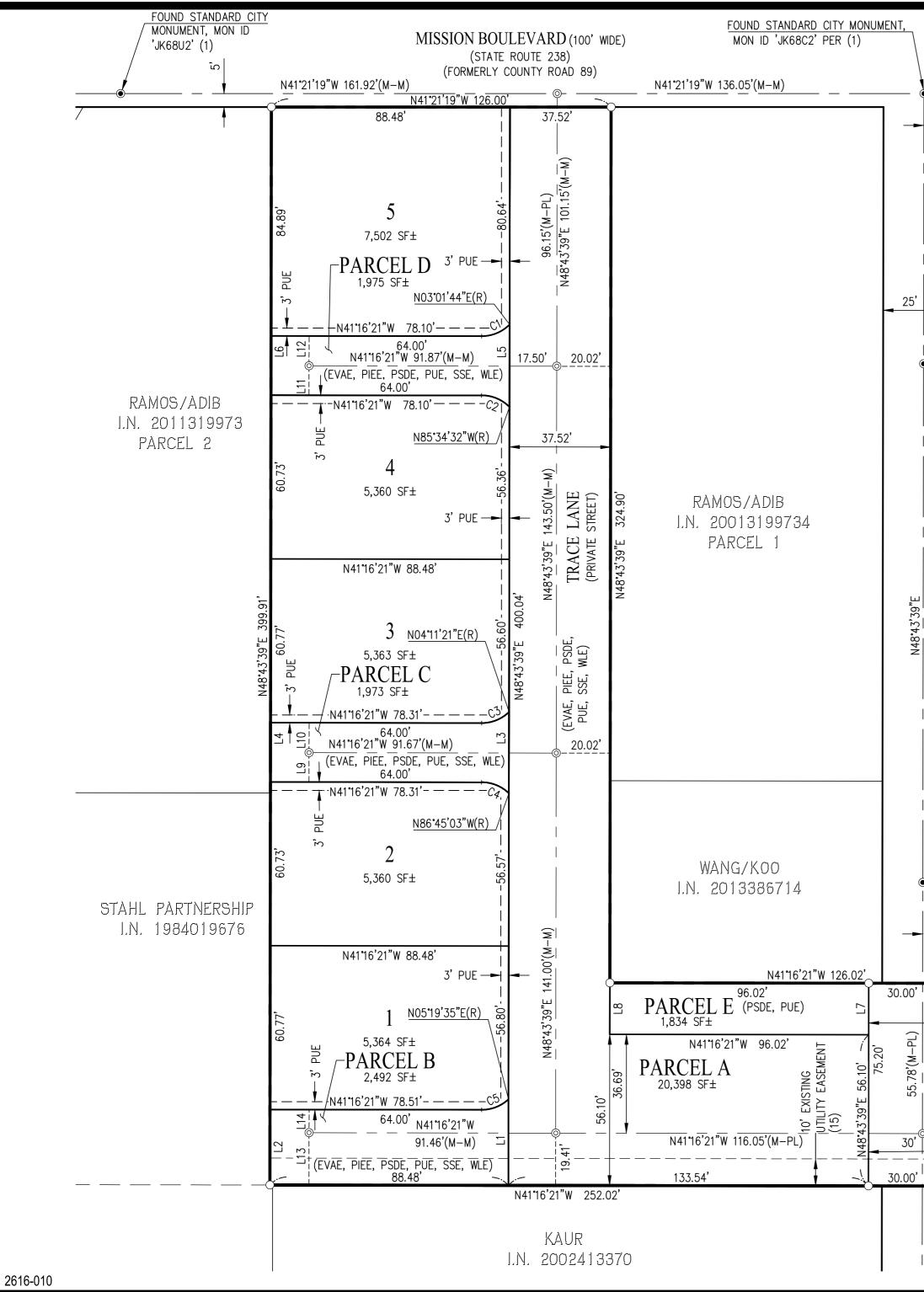
[ ] ALL TAXES AND SPECIAL ASSESSMENTS COLLECTED AS TAXES HAVE BEEN PAID AS CERTIFIED BY THE TREASURER-TAX COLLECTOR OF THE COUNTY OF ALAMEDA.

IN WITNESS WHEREOF, I HEREUNTO SET MY HAND THIS \_\_\_\_\_ DAY OF \_\_\_\_\_, 20 \_\_\_.

ANIKA CAMPBELL-BELTON CLERK OF THE BOARD OF SUPERVISORS COUNTY OF ALAMEDA. CALIFORNIA

DEPUTY CLERK





10' 100.25<sup>'</sup> (M-M) 30' TEMPO WAY N48\*4<u>3'39"E</u> 192.42' (M-M) TRACT 8428 VALLE VISTA AVENUE (FORMERLY COUNTY ROAD NO. 7723) 359 M 1 HUB LANE (M-PL) 10' 37.39 VALLĖ VISTA (PUBLIC STREET DEDICATION) 2,256 SF± N48° 30'

LINE TABLE BEARING LENGTH NO | L1 | N48°43'39"E | 31.99' L2 | N48°43'39"E 28.02' L3 | N48°43'39"E 30.33' L4 N48°43'39"E 22.00' L5 N48°43'39"E 30.75' L6 N48°43'39"E 22.00' L7 | N48°43'39"E 19.10' L8 N48°43'39"E 19.10' L9 N48°43'39"E 10.89' L10 N48°43'39"E 11.11' L11 | N48°43'39"E 10.89' L12 N48°43'39"E 11.11' L13 N48°43'39"E 19.41' L14 | N48°43'39"E | 8.61'

 $(\mathbf{N})$ 

| CURVE TABLE |        |                    |        |
|-------------|--------|--------------------|--------|
| NO          | RADIUS | DELTA              | LENGTH |
| C1          | 14.50' | 45 <b>°</b> 41'55" | 11.57' |
| C2          | 14.50' | 45 <b>°</b> 41'49" | 11.56' |
| C3          | 14.50' | 44 <b>°</b> 32'18" | 11.27' |
| C4          | 14.50' | 44 <b>°</b> 31'18" | 11.27' |
| C5          | 14.50' | 43°24'04"          | 10.98' |

# **REFERENCES:**

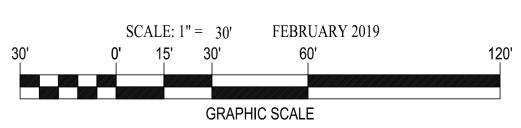
(#) INDICATES REFERENCE NUMBER (1) RECORD OF SURVEY 2604 (40 RS 8) (GRID) (2) TRACT 3749 (135 PM 1) (3) TRACT 2095 (41 M 55) (4) TRACT 4434 (136 M 5) (5) I.N. 2018152492 (6) TRACT 4860 (162 M 40) (7) TRACT 8032 (329 M 14) (8) I.N. 2011319973 (9) I.N. 1984019676 (10) I.N. 2013386714 (11) I.N. 2002413370 (12) TRACT 7215 (275 M 13) (13) I.N. 2008331153 (14) RE 001 IM 203 (15) AQ 39018 (16) RECORD OF SURVEY NO. 3019 (45 RS 6) (17) C.O.H. MONUMENT MAP 1-12 (18) TRACT 3791 (104 M 36) (19) TRACT 7015 (235 M 71) (20) RECORD OF SURVEY NO. 788 (13 RS 35)

# TRACT 8446 SOHAY

CONSISTING OF 4 SHEETS FOR 30 CONDOMINIUM UNITS BEING A SUBDIVISION OF PARCEL 1, 2 AND 3 DESCRIBED IN THE GRANT DEED RECORDED UNDER INSTRUMENT NO. 2018152492 OFFICIAL RECORDS OF ALAMEDA COUNTY. CITY OF HAYWARD, CALIFORNIA

### Carlson, Barbee & Gibson, Inc.

CIVIL ENGINEERS • SURVEYORS • PLANNERS SAN RAMON • WEST SACRAMENTO



# **BASIS OF BEARINGS:**

THE BEARING N41<sup>•</sup>21<sup>'</sup>19"W BETWEEN MONUMENTS FOUND ALONG MISSION BOULEVARD, JK68C6 (AT VALLE VISTA AVENUE) AND JK68C6 (EC) SHOWN HEREON PER TRACT 8428 SOHAY FILED IN BOOK 359 AT PAGES 1–11, ALAMEDA COUNTY RECORDS, IS TAKEN AS THE BASIS OF BEARINGS FOR THIS MAP.



|           | SUBDIVISION BOUNDARY LINE  |
|-----------|--|
|           | RIGHT OF WAY LINE  |
|           |  |
|           | EASEMENT LINE  |
|           | MONUMENT LINE  |
|           | CENTERLINE   |
| (T)       | TOTAL DISTANCE   |
| (R)       | RADIAL BEARING   |
| R         | RECORD   |
| (M-M)     | MONUMENT TO MONUMENT   |
| (M-ML)    | MONUMENT TO MONUMENT LINE  |
| (CL-PL)   | CENTERLINE TO PROPERTY LINE  |
| ۲         | FOUND MONUMENT 2 1/2" BRASS DISK<br>STAMPED C.O.H. WITH PUNCH, UNLESS<br>OTHERWISE NOTED |
| 0         | SET STANDARD STREET MONUMENT,<br>LS 7960   |
| 0         | SET 5/8" REBAR AND CAP, OR NAIL<br>AND TAG, LS 7960                                      |
| $\otimes$ | MONUMENT SEARCHED FOR, NOT FOUND   |
| I.N.      | INSTRUMENT NUMBER  |
| EVAE      | EMERGENCY VEHICLE ACCESS   |
| C.O.H.    | CITY OF HAYWARD  |
| PIEE      | PRIVATE INGRESS EGRESS EASEMENT  |
| PUE       | PUBLIC UTILITY EASEMENT  |
| PSDE      | PRIVATE STORM DRAIN EASEMENT   |
| SSE       | SANITARY SEWER EASEMENT  |
| WLE       | WATER LINE EASEMENT  |
|           | HISTORIC RIGHT OF WAY LINE   |

# NOTE:

1. DISTANCES SHOWN ARE FEET (GROUND) AND DECIMALS

THEREOF. 2. ALL BEARINGS NOT SHOWN ARE PARALLEL OR AT RIGHT ANGLES TO GIVEN BEARINGS.

